



Cézeaux-Aulnat-Opme-Puy De Dôme: a multi-site for the long term survey of the tropospheric composition and climate change

Jean-Luc Baray^{1,2}, Laurent Deguillaume^{1,2}, Aurélie Colomb¹, Karine Sellegri¹, Evelyn Freney¹, Clémence Rose¹, Joël Van Baelen^{1,3}, Jean-Marc Pichon^{1,2}, David Picard¹, Patrick Fréville², Laetitia Bouvier^{1,2}, Mickaël Ribeiro¹, Pierre Amato⁴, Sandra Banson¹, Angelica Bianco^{1,4}, Agnès Borbon¹, Laureline Bourcier¹, Yannick Bras¹, Marcello Brigante⁴, Philippe Cacault², Aurélien Chauvigné^{1,5}, Tiffany Charbouillot^{1,4}, Nadine Chaumerliac¹, Anne Marie Delort⁴, Marc Delmotte⁶, Régis Dupuy¹, Antoine Farah¹, Guy Febvre¹, Andrea Flossmann¹, Christophe Gourbeyre¹, Claude Hervier², Maxime Hervo^{1,7}, Nathalie Huret^{1,2}, Muriel Joly^{1,4}, Victor Kazan⁶, Morgan Lopez⁶, Gilles Mailhot⁴, Angela Marinoni^{1,8}, Olivier Masson⁹, Nadège Montoux¹, Marius Parazols^{1,4}, Frédéric Peyrin², Yves Pointin¹, Michel Ramonet⁶, Manon Rocco¹, Martine Sancelme⁴, Stéphane Sauvage¹⁰, Martina Schmidt^{6,11}, Emmanuel Tison¹⁰, Mickaël Vaïtilingom^{1,4,12}, Paolo Villani¹, Miao Wang¹, Camille Yver-Kwok⁶, Paolo La^{8,13}

- ¹ Université Clermont Auvergne, CNRS, Laboratoire de Météorologie Physique, UMR 6016, Clermont Ferrand, France
- ² Université Clermont Auvergne, CNRS, Observatoire de Physique du Globe de Clermont Ferrand, UMS 833, Clermont Ferrand, France
- ³ Université de la Réunion, CNRS, Météo-France, Laboratoire de l'Atmosphère et des Cyclones, UMR 8105, St Denis de la Réunion, France
- ⁴ Université Clermont Auvergne, CNRS, SIGMA Clermont, Institut de Chimie de Clermont-Ferrand, UMR 6296, Clermont-Ferrand, France
- ⁵ Université Lille, CNRS, Laboratoire d'Optique Atmosphérique, UMR 8518, Villeneuve d'Ascq, France
- ⁶ Université Paris-Saclay CEA-CNRS-UVSQ, Laboratoire des Sciences du Climat et de l'Environnement, UMR 8212, Gif-sur-Yvette, France
- ⁷ MeteoSwiss, Payerne, Switzerland
- ⁸ Institute for Atmospheric Sciences and Climate, National Research Council, Bologna, Italy
- ⁹ Institut de Radioprotection et de Sécurité Nucléaire, Saint Paul lez Durance, France
- ¹⁰ IMT Lille Douai, Univ. Lille, SAGE – Département Sciences de l'Atmosphère et Génie de l'Environnement, Lille, France
- ¹¹ Institut für Umwelphysik, University of Heidelberg, Heidelberg, Germany
- ¹² Université des Antilles, Laboratoire de Recherche en Géosciences et Energies, EA 4539, Pointe-à-Pitre, Guadeloupe, France
- ¹³ University Grenoble-Alpes, CNRS, IRD, INPG, IGE UMR 5001, Grenoble, France

Correspondence to: Jean-Luc Baray (J.L.Baray@opgc.fr) and Laurent Deguillaume (laurent.deguillaume@uca.fr)

Abstract. For the last twenty-five years, CO-PDD (Cézeaux-Aulnat-Opme-puy de Dôme) has evolved to become a full instrumented platform for atmospheric research. It is nationally accredited by CNRS, the French national center for scientific research, and recognized as a global station in the GAW network (Global Atmospheric Watch). It is a reference site of the European and national research infrastructures ACTRIS (Aerosol Cloud and Trace gases Research Infrastructure) and ICOS (Integrated Carbon Observing System). The site located on-top of the puy de Dôme mountain (1465 m a.s.l.) is completed by additional sites located at lower altitudes and adding the vertical dimension to the atmospheric observations: Opme (660 m



a.s.l.), Cézeaux (410 m) and Aulnat (330 m). On the sites has been developed a unique combination of *in-situ* and remote
 40 sensing measurements capturing and documenting the variability of particulate and gaseous atmospheric composition, but
 also the optical, biochemical and physical properties of aerosol particles, clouds and precipitations. Given its location far
 away from any major emission sources, its altitude and the mountain orography, the puy de Dôme station is ideally situated
 to sample different air masses in the boundary layer or in the free troposphere depending on time of day and seasons. It is
 also an ideal place to study cloud properties with frequent presence of clouds at the top in autumn and winter. As a result of
 45 the natural conditions prevailing at the site and of the very exhaustive instrumental deployment, scientific studies at puy de
 Dôme strongly contribute to improving the knowledge in atmospheric sciences including the characterization of trends and
 variability, the understanding of complex and interconnected processes (microphysical, chemical, biological, chemical and
 dynamical) and providing a reference point for climate models. In this context, CO-PDD is a pilot site to conduct
 instrumental development inside its wind tunnel for testing liquid/ice cloud probes in natural conditions, or *in-situ* systems to
 50 collect aerosol and cloud. This paper reviews 25 years (1995-2020) of atmospheric observation at the station, and related
 scientific research contributing to atmospheric and climate science.

1 Introduction

Atmospheric greenhouse and reactive gases, aerosol particles and atmospheric water (water vapor, clouds and precipitation),
 as well as their interactions, play a crucial role for weather and climate systems (IPCC, 2013). Despite the vast improvement
 55 of global models and satellite observations, the necessity of local and sustainable observations remains for model
 assimilation and validation, and allows the understanding of atmospheric processes to be improved. It is therefore crucial to
 maintain fully-instrumented stations for the long-term monitoring of the atmospheric composition with a high technological
 and scientific level. These stations are especially useful within the framework of larger observation networks such as the
 Global Atmosphere Watch program (GAW).

60 CO-PDD combines *in-situ* and remote sensing observations from different connected sites (Cézeaux-Aulnat, Opme and puy
 de Dôme) at different altitudes allowing the evolution of the composition of the troposphere of central France to be
 documented (Figure 1). The puy de Dôme station (PUY, 45.77°N, 2.96°E, 1465m a.s.l.) is located about fifteen kilometers
 far from immediate pollution sources, Opme (45.71°N, 3.09°E, 660 m) is located in a semi-rural area, and the Cézeaux
 (45.76°N, 3.11°E, 410 m) and Aulnat sites (45.79°N, 3.15°E, 330 m) are located in a suburban area, near the city of
 65 Clermont-Ferrand. The sites are 10 to 15 km apart.

PUY is the highest point of the “Chaîne des Puys”, a north-south oriented volcanic mountain range, presenting orographic
 barrier to the prevailing oceanic westerly winds, documented by trajectory analysis (Hervo et al., 2014). The height of the
 mixing layer varies between day and night, and as a function of the meteorological conditions between 700 m and 2200 m
 a.s.l. (Farah et al., 2018). The altitude puts PUY below or above the atmospheric mixing layer, depending on season. PUY is
 70 in free tropospheric conditions 50% of the time in winter, but it is in the mixing layer most of the time in summer. In



addition, dynamical exchanges between these two atmospheric compartments can occur and significantly influence the lifetime and transport of aerosol particles injected in the free troposphere (Freney, 2016). A systematic analysis of webcam images shows that the PUY summit is in cloudy conditions on average 30% of the time, the cloud occurrence varies from 20% in summer to 60% in winter during the year (Baray et al., 2019). The variety of cloud situations encountered
 75 (orographic, frontal, convective clouds...) makes the PUY station a strategic location for cloud observations.

The station serves the objective to provide to the scientific community a facility for hosting experiments and a set of long-term measurements to investigate the processes linking gases, aerosols, clouds and precipitation and the impact of anthropogenic changes on climate (cloud, radiation) and meteorology (precipitation). It is a unique place to study key research topics such as the nucleation of new particle and their interactions with atmospheric water vapor, bio-physico-
 80 chemistry of clouds or secondary organic aerosol formation resulting from gas-phase precursors.

CO-PDD has been in operation for more than 25 years. The purpose of this paper is to provide an overview of this station, including its history (Section 2), the scientific context and main scientific questions (Section 3), the national and international structuration (Section 4), a technical description of the observation systems (Section 5), some highlights of major scientific results derived from CO-PDD observations (Section 6), future plans and concluding remarks (Section 7).

85 The list of acronyms is given in Appendix A.

2 History

The puy de Dôme mountain has a very long history measuring atmospheric parameters. Already, in September 1648, Blaise Pascal and his brother-in-law Florin Périer perform the Torricelli experiment at the puy de Dôme to prove the change of the atmospheric pressure with altitude. Two centuries later, the destruction of the French fleet during the Crimean War by a
 90 storm in 1854, was the triggering event for the study of meteorology in France. The history of the observatory at the top of puy de Dôme begins in 1869, when Émile Alluard (1815-1908), Professor of physics at the Faculty of Sciences of Clermont-Ferrand, proposed to the political authorities to install a mountain meteorological observatory at the top of the puy de Dôme. The construction began in 1872, was completed in 1875 and inaugurated on 22 August 1876. The observatory was composed of two stations: the upper station at the top of puy de Dôme summit, and a lowland station located about 1000 meters below,
 95 in the city of Clermont-Ferrand (Figure 2). The upper station was a seven meters tower, connected to the house of the station keeper by a tunnel, and equipped with thermometers, anemometers, mercury recording barometer, Hasler thermo-hygrograph, rain gauge, and condensation hygrometer (Anon, 1876). The responsibility of the observatory changed in 1925, becoming the Institut et Observatoire de Physique du Globe (IOPG) of Clermont-Ferrand. 45 years later, a research laboratory, the Laboratoire de Dynamique et Microphysique de l'Atmosphère (LDMA), was created at the University of
 100 Clermont-Ferrand by Professor Guy Soulage in 1970, becoming the current Laboratoire de Météorologie Physique (LaMP) in 1977 when associating with the French National Centre for Scientific Research (CNRS). In 1986, the Observatory merged with the Atmospheric Research Group and the Department of Earth Sciences to form an Observatory of the Sciences of the



Universe (OSU) named Observatoire de Physique du Globe de Clermont-Ferrand (OPGC). In this framework, starting in the late 80's, the LaMP/OPGC began to perform precipitation measurements with mobile instruments deployed in the basin of
 105 Clermont (Cézeaux and Opme) and dynamical measurements with wind profilers. Measurement campaigns have also been performed on other sites such as "Cévenol" region (ANATOL RADAR in S-Band, rain gauges and since 2006, disdrometers, micro rain and X-band RADARs). Cézeaux hosts also a LIDAR system in operation since 2008. Two intermediate sites were also instrumented for a better description of the dynamical and meteorological context: Opme in 1999 and more recently Aulnat in 2012. The microphysical and chemical observations at the puy de Dôme began in 1995. The puy de Dôme chalet
 110 was completely renovated in 2010 and present form is presented here. More than 70 atmospheric variables are currently measured at PUY, Cézeaux, Aulnat and Opme (Figure 3). The exhaustive list of measurement systems currently in operation at PUY, Opme and Cézeaux/Aulnat is given in Tables 1, 2 and 3 respectively. Figure 4 presents a time series of temperature measured at PUY, compiling historical and current data sets. For hourly averages, the coldest temperature measured at PUY is -27.2°C, on 10 February 1956, and the hottest temperature is +30.1°C, on 27 June 2019. This temperature record has been
 115 measured when a short heat wave occurred over Western Europe, caused by a mass of hot air coming from the Sahara desert. Average temperatures exceeded by 2°C the regular mean. It has become the hottest June ever recorded in Europe (<https://climate.copernicus.eu/record-breaking-temperatures-june>). The linear regression line on all points has a slope of +1.4±0.7°C per century (Figure 4). This increase is not far from the increase of almost 2°C of the European air temperature series since the latter half of the 19th century, recorded from different datasets of ECMWF; KNMI; NASA; Met Office
 120 Hadley Centre, NOAA; and JMA (<https://climate.copernicus.eu/surface-temperature>).

3 Scientific questions

One objective of CO-PDD is to document the evolution of the tropospheric composition over long periods, to quantify the role of anthropogenic emissions in this evolution, and to contribute to better understanding of atmospheric processes driving the observed variability. The localization of the stations and the complementarity of remote sensing and *in-situ*
 125 measurements are optimal to evaluate local/regional transport and environmental variability of atmospheric components. The stations are equipped with various sensors and analyzers to document chemical, biophysical, and physical properties of gases, aerosols, clouds and precipitation. The wind tunnel at PUY allows more particularly the study of cloud microphysical properties under natural atmospheric conditions (see Section 5 for technical description). These complex atmospheric processes, especially gas/aerosol/cloud interactions are still poorly understood and parameterized in models (from the
 130 detailed process models to the more parameterized chemistry/transport and global models). Those processes have to be studied considering atmospheric transport that is investigated by remote sensing and modeling. More specifically, a panel of key scientific topics exists for all the investigations performed within the CO-PDD activities and that will be continued or developed in the future (Figure 5).



- Long-term evolution of the multiphasic chemical composition at CO-PDD allows to analyze the anthropogenic influence, and to characterize/discriminate the temporal evolution of sources (gas/aerosol). In this framework, the location of the PUY station near the interface between the mixing layer and the free troposphere allows to study these time evolutions in different and contrasted situations.
- The configuration of the CO-PDD observation site allows the description of complex interactions between atmospheric components (gas, aerosol particle, water) under natural conditions. Aerosol nucleation processes, gas to liquid partitioning, Cloud condensation nuclei (CCN)/Ice Nuclei (IN) properties of aerosol particles have been for example extensively studied, resulting in instrumental developments.
- The transformations from gas-phase precursors to the formation of secondary aerosol (SOA) are also actively studied. They can be of a chemical (oxidation processes of the organic matter), physical (microphysical processes linking water vapor, liquid and ice clouds and precipitation) or biological (role of microorganisms in consuming/producing new chemical compounds in the cloud water) nature.
- A better understanding of the precipitation and dynamical context (micro-scale meteorology, vertical atmospheric structure) of these observations is crucial to analyze the atmospheric evolution.

All the above issues are crucial since they are linked to scientific questions related to atmospheric composition, pollution and climate, and their time evolution. CO-PDD has also the objective to provide quality data for model validations and developments (i.e., parameterization for example), as well as for validating satellite remote sensing retrievals.

4 French and international structuration

The CO-PDD site has the dual objective to be research platform opened to scientists Worldwide and a site operated in the framework of national and international networks. The most significant investments (construction and scientific equipment) have been made through regional strategic development of Region Auvergne (now Auvergne-Rhône-Alpes) and local authorities (department of puy-de-Dôme, Clermont-Ferrand metropole...). Research Institutions (CNRS-INSU, CNES, IRSN), and University Clermont-Auvergne also provided substantial support but, as for many research infrastructures, availability of regional funding schemes has been essential.

Beneficiaries from investment funds are the core research institutes operating at the site on a continuous basis: the observatory (OPGC), and the research laboratory (LaMP) for research investigations. The local research framework Environmental Research Federation (FRE) (Clermont Auvergne University) has initiated innovative and cross-disciplinary programs involving the ICCF ("Institute of Chemistry, Clermont-Ferrand") laboratory focusing on interactions between biodiversity and physicochemical processes in the atmosphere.

At national level, the site is recognized as a national observation center by CNRS-INSU (Institut National des Sciences de l'Univers) in the framework of national infrastructures or services such as ACTRIS-France (Aerosol Cloud and Trace gases Research Infrastructure) grouping activities of AERONET-Photons (AEROSol RObotic NETwork), CLAP (CLimate



Relevant Aerosol Properties), ICOS-France (Integrated Carbo Observation System), IRSN (Institut de Radioprotection et de
 Sûreté Nucléaire), OPERA (Permanent observatory of the radioactivity), and RENAG (REseau NAional GNSS permanent).
 CO-PDD is supported by the French governmental space agency (CNES). CO-PDD hosts also internal Observation Services
 of OPGC, for reactive gases (PUY-GAZ) and for *in-situ* cloud properties (PUY-CLOUD). CO-PDD has also been involved
 in a lot of operations connected to research funded under short-term research programs obtained either through the CNRS
 research program, the National Agency for Research (ANR) or the European Union under FP4, FP5, FP6 and H2020
 projects.

CO-PDD is indeed active in the international dimension of the structures described previously in the national context, such
 as ICOS and ACTRIS (with the ID of PUY). CO-PDD contributes to different networks either research or policy-oriented
 and organized at national and international levels, AERONET, EARLINET (“European Aerosol Research LIDAR
 Network”), EMEP as part of the Convention on long-range Transport of pollutants in Europe, E-Profile of EUMETNET,
 and GAW (Global Atmosphere Watch). PUY has been labeled as a GAW regional station in 2012 and then GAW global
 station in 2014. GAW is a program of the World Meteorological Organization (WMO) which aims to understand and
 evaluate the increasing influence of human activity on the global atmosphere. The station is the 30st in the world to receive
 this international recognition and the first in Metropolitan France.

CO-PDD participates to the transnational access program, which houses intensive measurement campaigns carried out by
 foreign scientific teams. For example, instrumental inter-comparisons of sensors measuring the microphysical properties of
 liquid clouds have been conducted recently (Guyot et al., 2015), but also campaigns to study aerosols - ice crystals
 interactions (PICNIC campaign, October 2018) or greenhouse gases spatial distributions (MAGIC campaign, June 2019, see:
<https://magic.aeris-data.fr/>). The data regularly produced by CO-PDD is frequently used for European aerosol
 phenomenology studies such as, for example, the study of the scattering properties of atmospheric aerosol particles from 28
 ACTRIS sites including PUY (Pandolfi et al., 2018) or new particle and SOA formation (Dall’Osto et al., 2018). The data of
 the wind profilers are processed inside the E-Profile network and assimilated as such in the global model of the European
 Centre for Medium-Range Weather Forecasts (ECMWF).

5 Technical description of observation systems

5.1 Aerosol

5.1.1 *In-situ*

After preliminary measurements done during the CIME experiment (Laj et al., 2001), PUY has been increasingly
 instrumented with *in-situ* aerosol measurements. As a result of the frequency of cloudy conditions, specific inlets dedicated
 to cloud aerosol particles sampling are necessary. The upper size cut of the whole air inlets (WAI) is at least 30 microns (at a
 maximum wind speed of 7 m s⁻¹), allowing the sampling of a large fraction of cloud droplets (Figure 6a). These cloud



droplets are quickly evaporated in the inlet and then sampled by a suite of aerosol instrumentation within the station. All the instruments described here are operated behind a WAI, with the exception of the (N)AIS and PSM. These two instruments described below are dedicated to the monitoring of newly formed aerosol particles with diameters less than 10 nm, for which a shorter sampling line was needed to limit diffusion losses.

Particle size distribution:

Since 2005, a suite of instruments has progressively equipped the PUY station to monitor particles as well as ion size distributions over a broad size range, from few nanometers up to few tens of micrometers. Particle size distribution in the range between 10 and 400 nm has been measured at PUY since 2005 using a custom-built Scanning Mobility Particle Sizer (SMPS). SMPS inversion is made with the szdist algorithm developed at LaMP and available online (<https://hal.archives-ouvertes.fr/hal-01883795>). The inversion assumes a theoretical transfer function for the differential mobility analyzer (DMA) and takes into account the Condensation Particle Counter (CPC) efficiency and the charge equilibrium state. It also includes multiple charge correction and account for diffusion losses in the instrument. Data quality is regularly checked during inter-calibration procedures and inter-comparison workshops, initially conducted in the frame of the EUSAAR project (European Supersites for Atmospheric Research) and since 2011 within the ACTRIS project (Wiedensohler et al., 2012). The supermicronic fraction of the particle size distribution (0.3 to 20 μm) is measured at PUY with an optical particle counter (OPC, Grimm model 1.108).

Air ion Spectrometer (AIS, Airl Ltd., Mirme et al., 2007) and Neutral cluster and Air ion Spectrometer (NAIS, Airl Ltd., Manninen et al., 2016; Mirme and Mirme, 2013) comprise two identical cylindrical DMA which allow simultaneous measurement of positive and negative ions. Each analyzer operates with high flow rates (sample 30 L min^{-1} , sheath 90 L min^{-1}) in order to reduce diffusion losses in the sampling lines and further ensure a significant signal to noise ratio, even when ion concentrations are low. In addition to this so called “ion mode”, NAIS allows particle sampling in the same manner as the ion measurement, except that in the “particle mode”, particles are first unipolarly charged by ions produced by a corona discharge. Each measurement cycle is followed by an offset cycle.

(N)AIS are operated discontinuously at PUY since 2007 to document the lower end of the aerosol size range. They both provide ion size distributions in the range 0.8 – 42 nm in normal temperature and pressure-conditions (NTP), and NAIS allows additional monitoring of particle size distribution between ~2 and 42 nm in NTP-short inlet (length 30 cm), approximately 2 m from the ground, and have been operated on the roof of the chalet since then (11 m above the ground). Good consistency was observed between the data collected with the different AIS and NAIS successively deployed at the site (Rose et al., 2013).

In order to complement NAIS observations and get further insight into the first stages of the formation process of neutral particles, measurement of particle concentration in the size range between ~1 and 2.5 nm was initiated in 2012 with a Particle Size Magnifier (PSM, Airmodus Ltd., Vanhanen et al., 2011). The PSM is a mixing type instrument in which the activation of particles results from a rapid and turbulent mixing of the cooled sample flow and heated clean air saturated with



diethylene glycol. Counting of the grown particles (mean diameter ~ 90 nm), is then performed with an ordinary CPC (TSI 3010). The activation of a cluster is mainly determined by its size, but its charge and chemical composition affect also the process (Kangasluoma et al., 2013). As a result, there is a systematic uncertainty in atmospheric PSM measurement related to the fact that calibrations of the instrument are performed in the lab with a limited number of known compounds. The instrument was initially operated behind a WAI, and has later been moved on the roof of the chalet (September 2013), close to the (N)AIS, in order to decrease the length of the inlet (individual inlet ~ 30 cm) and further reduce the cluster loss in the sampling lines. PUY is among the first sites equipped with a PSM and measurements from different sites have been recently compared (Kontkanen et al., 2017).

240 *Optical properties:*

A Multi-Angle Absorption Photometer (MAAP) is in operation at PUY since 2008. MAAP is an optical analyzer combining transmission and reflectometry (Petzold and Schönlinner, 2004). MAAP measures the radiation transmitted and backscattered by the particles impacted on a filter, using a two-flux radiative transfer model to minimize the influence of diffusion during absorption measurements. Measurements provided by the instrument are soot carbon (BC) concentrations, from which the absorption coefficient can be traced by multiplying the BC concentration by the specific absorption coefficient ($6.6 \text{ m}^2 \text{ g}^{-1}$).

The TSI 3563 nephelometer measures the scattering of light from a laser source by aerosols and ice crystals. This light is detected at several wavelengths (450, 550 and 700 nm) at different angles by 2 optoelectronic sensors rotating around the sampling volume. This instrument provides integrated measurement of scattered light for angles between 7° and 170° and backscattered between 90° and 170° . The nephelometer has been in operation at PUY since June 2006. The intersection of the particles with the beam produces a diffuse light at the level of the sampling volume, whose analysis makes it possible to obtain the diffusion and extinction coefficients, and asymmetry factor of the diffusing elements (aerosols, ice crystals). The combination of the MAAP and the nephelometer makes it possible to calculate the simple diffusion albedo ω_0 .

255 *Chemical properties:*

For online measurements an aerosol chemical speciation monitor with a time of flight mass spectrometer (ACSM-ToF) is installed and operating at PUY since 2015. This instrument provides a continuous measurement of aerosol chemical properties with a time resolution from 10 to 30 minutes. The instrument response is determined from calibrations with ammonium nitrate solutions at regular intervals (Fröhlich et al., 2013). This instrument is capable of measuring the chemical composition of the submicron non-refractory fraction of the organic and inorganic species NO_3^- , SO_4^{2-} , NH_4^+ , and Cl^- (Ng et al., 2011).

Day and night filters are sampled weekly for Organic and Elementary carbon (OC/EC) and major ions measurement. Quartz filters are used to analyze EC/OC with a Sunset analyzer. Cations (sodium, ammonium, potassium, magnesium, and



calcium) are analyzed with a Dionex ICS-1500 chromatograph. Concentrations of major water soluble anions (chloride,
265 nitrate, sulfate and oxalate) are determined with a Dionex IC25 chromatograph.

Hygroscopic properties:

CCN measurements were initiated at PUY in 2011 with a miniature continuous-flow streamwise thermal gradient CCN
chamber (CCNc) (Roberts and Nenes, 2005). The ability of aerosol particles to form a cloud droplet is determined using a
270 cloud condensation nuclei chamber (CCNc). Monodisperse aerosol particles (selected using a DMA), are introduced in the
CCNc growth column, where it is surrounded by a clean humidified sheath flow. Growth tube walls are continuously wetted
with water and the obtained supersaturation is determined by the aerosol flow rate and the column temperature gradient
which can both be varied to provide saturations of 0.1 to 0.5%. The CCN number concentration is determined by means of
an optical detector at the end of the growth tube, and, for a given size, the activated fraction of the aerosol is inferred from
275 the particle concentration measured by a condensation particle counter (CPC, TSI 3010) operated after the DMA and, in
parallel to the CCNc. From 2012 onwards, the DMA and the CCNc have been arranged in a single instrument designed at
LaMP called “SCANOTRON”, which provides similar measurement as the initial setup but is more compact and eases
measurement procedures as well as data analysis. Calibrations of the CCNc are performed on a regular basis using
ammonium sulfate and sodium chloride.

280 The hygroscopicity of aerosols is measured with the Hygroscopic Tandem Differential Mobility Analyzer (HTDMA), an
instrument designed at LaMP composed of two DMAs in a tandem arrangement (Villani et al., 2008). This system makes it
possible to know the increase in diameter caused by humidity: the hygroscopic growth factor, linked to the chemical
composition of the aerosol particles. Ammonium sulfate calibrations and dry scans are performed periodically. HTDMA
participated in various international inter-comparisons in the framework of the European EUSAAR project (Duplissy et al.,
285 2009) and showed, during the ammonium sulfate calibration, that the uncertainty of the measured hygroscopic growth factor
was 2%.

5.1.2 Remote sensing

Aerosol profiles:

290 A Rayleigh-Mie-Raman LIDAR system is in operation at Cézeaux since 2008. This LIDAR is dedicated to the observation
of aerosol particles, but also of cirrus clouds and water vapor. It was designed by the Gordien Strato company and built by
the Raymetrics company in 2007. The laser source is a Quantel CFR-400 operating in the ultra-violet range (355 nm). The
receiving telescope is a 400 mm Cassegrain telescope. The receiving box splits the receiving light in 4 different channels, 2
elastic channels with polarization splitting (parallel and cross), 2 inelastic channels at 387 nm and 408 nm for nitrogen and
295 water vapor Raman scattering. Due to the biaxial configuration of the LIDAR system, the laser beam overlaps completely
the field of view of the telescope at about 1000 m above the LIDAR, and is in a partial overlap at about 500 m. Since 2013,



the operation is automatized to operate continuously the elastic channels during day and night, and the inelastic channels during night only for appropriate conditions. The LIDAR produces profiles of backscatter signal, from which level 2 data are calculated: water vapor mixing ratio, and aerosol/cirrus extinction and backscattering coefficient (Fréville et al., 2015). In 2018, the COPLid improvement project (Figure 6d) made it possible to change the laser source for a more powerful laser, to optimize the infrastructure of the LIDAR inside the building of the University, and to add acquisition channels at 532 and 1064 nm wavelengths for aerosol-cirrus measurements. In this up-to-date configuration, the Cézeaux LIDAR system reaches the optimal configuration requested by EARLINET standards, allows to retrieve aerosol microphysics and is more appropriate to compare aerosol and cloud products with present and future satellite retrievals as CALIOP (Cloud-Aerosol LIDAR with Orthogonal Polarization, since 2006) onboard CALIPSO and ATLID (Atmospheric LIDAR) onboard EarthCare (Earth Clouds, Aerosols and Radiation Explorer, launch planned in 2021).

Aerosol vertical columns:

A CIMEL CE318 automatic sun tracking photometer is in operation at Cézeaux since 1999 in collaboration with the LOA (Laboratoire d'Optique Atmosphérique, Lille, France) and in the framework of the AERONET international network (Holben et al., 1998). The photometer measures the solar radiance in 5 spectral bands: 440, 670, 870, 936, and 1020 nm. The spectral band of 870 nm is measured from 3 polarized channels of 120 degrees. This instrument provides the integrated optical thickness of atmospheric aerosols, and the Angström coefficients calculated from the direct solar radiance. It can also retrieve the volume size distribution (fine and coarse modes), through multi-angular solar radiance measurements with an inversion algorithm detailed in (Dubovik and King, 2000).

5.2 Greenhouse gases

Greenhouse gases (CO_2 , CH_4 , N_2O and SF_6) measurements in November 2000 as part of the French monitoring program SNO-RAMCES/ICOS-France (Broquet et al., 2013; Lopez et al., 2015; Ramonet et al., 2010; Sturm et al., 2005). Three types of analyzers have been used: non-dispersive infrared instruments (NDIR, LICOR-6251 from 7 November 2000 to 20 November 2007; LICOR-6252 from 21 November 2007 to 03 April 2011); gas chromatography (GC, Agilent HP-6890N from July 2010 to April 2015); and cavity ring-down spectrometers (CRDS) commercialized by PICARRO (G1301/#76 from 3 April 2012 to 2 February 2015; G2401/#285 from 2 February 2015 to 25 August 2016; G2401/#473 since 25 August 2016).

The automated gas chromatograph (GC) system (Agilent HP-6890N) was equipped with a flame ionization detector (FID) with a nickel catalyst for CH_4 and CO_2 detection and a micro electron capture detector (μECD) for N_2O and SF_6 detection (Lopez et al., 2015). Two working standards, each calibrated against the WMO scale, were injected every 30 min to correct for instrumental drifts. Data control quality was insured through hourly injections of a target gas and regular instrumental calibrations were performed using three WMO calibrated compressed air cylinders.



Following the ICOS standard protocol, the Picarro instruments are calibrated upon a suite of 4 calibrated compressed air
 330 cylinders provided by the ICOS Calibration center (calibrated against the WMO scale) every two to four weeks, and quality
 control of the data are ensured by regular analysis of two target gases (with known and calibrated concentrations); one short
 term target gas analyzed for 30 min at least twice a day and one long term target gas analyzed for 30 min during the
 calibration procedure (enabling a long term -10 years at least- data quality control).

For all instruments, ambient air is pumped from the roof platform through a 10 m long dekabon tubing and dried via a glass
 335 trap cooled by a cryocooler at -60°C prior injection into the analyzer. The drying system has been suppressed in August 2016
 with the installation of the CRDS, allowing measurement of atmospheric moisture content. The Picarro analyzer enabling a
 measurement of atmospheric moisture content, they are used to correct the measured GHG concentrations.

The GC setup allows analyzing approximately five atmospheric samples per hour, whereas the infrared instruments (NDIR,
 CRDS) allow continuous measurements (minute or hourly averages are made for raw data measured every 2.5 sec).

340 In addition to the continuous measurements, glass flasks are weekly sampled for $\delta\text{O}_2/\text{N}_2$ and CO_2 analysis at the Physics
 Institute, University of Bern (Sturm et al., 2005; Valentino et al., 2008), and for CO_2 , CH_4 , CO , N_2O , SF_6 , H_2 measurements
 at the laboratory LSCE. Isotopic content measurements of CO_2 ($\delta^{13}\text{C}$ and $\delta^{18}\text{O}$) have also been performed on the flasks
 samples at LSCE until 2016. CO_2 and CH_4 measurements at PUY have been certified by a GAW audit in April 2016. During
 this audit, the station also hosted the ICOS mobile laboratory which is circulating within the ICOS network in order to
 345 evaluate the compliance to the ICOS protocols.

5.3 Reactive trace gases

5.3.1 *In-situ*

Ozone measurement:

Since 1995 a UV photometric analyzer (from 1995 to 2003: a model commercialized by Environment SA; from 2003 to
 350 2017, a Thermo Scientific model TEI 49c; since 2017, a Thermo scientific model TEI 49i) has provided ambient
 measurements of concentrations of ozone (O_3). The Model 49i uses a dual-cell photometer, the concept adopted by the
 National Institute of Standards and Technology as the principle technology for the national ozone standard. It measures the
 amount of ozone from 0.05 ppb concentrations up to 200 ppm (response time of 20 s, precision of 1 ppb). The calibration is
 performed every 3 months using a dynamic standard mixture generator (ANSYCO), which is certified and traceable to the
 355 national calibration chain for air quality. Therefore, it has been checked in the framework of a GAW audit in 2014.

NO_x and SO_2 measurement:

The measurement of NO_x ($\text{NO} + \text{NO}_2$) has been deployed at PUY since 2003 using an analyzer by chemiluminescence (from
 2003 to 2018, a Thermo scientific model TEI 42cTL; since 2019, a Thermo Scientific model 42iTL). The instrument
 360 measures directly NO and indirectly NO_x after conversion into NO . Until 2012, the converter was a molybdenum one which



is not selective for NO₂ since it converts also part of other NO_y (especially HONO, HNO₃, and PAN). Since December 2012, a Blue Light Converter (BLC) specific for the selective conversion of NO₂ equips the analyzer. Since, the NO_x measurement protocol follows the ACTRIS standard operation procedure. Datasets are validated each year and are available on the EBAS database website (<http://ebas.nilu.no>). SO₂ concentrations are measured since 2003 with a Thermo Scientific model 43i, changed for a Thermo Scientific model 43iTL in 2017. NO, NO₂ and SO₂ are calibrated every month with reference mixtures obtained from the dynamic dilution of working standards (at 5 ppm), which are checked every years with traceable standards. The NO_x instrument took part in a side by side intercomparison held in Hohenpeissenberg in 2012 in the frame of the ACTRIS program.

370 *VOC measurement:*

Active sampling on sorbent cartridges is performed at PUY since 2010 to measure Volatile Organic Compounds (VOC). For this, a smart automatic sampling system (SASS) developed by TERA Environment is used. Gaseous compounds are sampled at approximately 6 m above ground level, using a Teflon sampling line, and then trapped into a Tenax® sorbent cartridge at a flow rate of 100 ml min⁻¹. The time duration of sampling varies between 40 min to 2-3 hours and allows the trapping of major anthropogenic and biogenic VOCs: C₅-C₁₄ n-alkanes, alkenes, terpenoids and aromatic compounds. The analytical device used for the cartridge analysis consists in a gas chromatograph - mass spectrometer system (GC-MS, Perkin Elmer) connected to an automatic thermal desorber (Turbomatrix Perkin Elmer). The analytical conditions are described in other recent articles (Dominutti et al., 2019; Wang et al., 2019). Since September 2018, an on-line GC-FID (gas chromatography - flame ionization detector) has been running at PUY for the on-line monitoring of non-methane hydrocarbons (NMHC) from C₂ to C₁₀. Air samples collected every 2 hours at 25 mL min⁻¹ during 40 minutes are dried through a semipermeable membrane (Nafion, Permapure Inc.) and introduced in a trap cooled by Peltier effect. This system is an adaptation of the Perkin Elmer Turbomatrix coupled with the GC-FID 6890 from Agilent. VOCs measurements follow the ACTRIS/GAW Standard Operating Procedures for sampling, calibrations and data validation. PUY has participated to an inter-comparison exercise through a round-robin test (Hoerger et al., 2015).

385 **5.3.2 In-situ measurements along the PUY slopes**

In 2012, the tourist train line called “Panoramique des Dômes” was opened and joined the base of the puy de Dôme to its summit. It has been equipped with a sampling platform containing an ozone analyzer (2B technology), temperature, pressure and humidity sensors (Figure 6c). This information is used to follow the concentration gradient along the slope of the puy de Dôme and to determine the mixing layer height and the inversion temperature that occurs along the slope of the volcano.



390 5.4 Cloud

5.4.1 In-situ

Microphysical measurement:

Gerber PVM-100 is a ground-based- scattering laser spectrophotometer for cloud droplets volume measurements and is manufactured by Gerber Scientific, Inc., Reston, Virginia. The laser light emitted at the wavelength $\lambda = 0.780 \mu\text{m}$ is dispersed by cloud droplets passing through the sampling volume of the 3 cm^{-3} probe. This light is collected by a lens system whose angle varies from 0.25 to 5.2° . The scattered light is converted into a signal which is proportional to the droplets density (or LWC) and the particle surface density (PSA) with a time resolution of 5 minutes (Gerber, 1984, 1991). It has been tested and inter-compared with other instruments during ACTRIS transnational access activities at PUY in May 2013 (Guyot et al., 2015).

400

Cloud sampling:

Since 2001, cloud water sampling is regularly performed at PUY using a dynamic one-stage cloud water impactor (Brantner et al., 1994), with a cut off diameter of approximately $7 \mu\text{m}$. Recently, a new cloud water collector was developed to increase the efficiency of collection (Figure 6). Before sampling, the aluminum impactor is cleaned and sterilized by autoclave to allow micro-biological investigations. A fraction of the cloud water sample is filtered immediately after collection to eliminate microorganisms or particles, while another fraction is kept unfiltered for microbiological measurements. Different bio-physico-chemical parameters are determined systematically on cloud water samples filtered and non-filtered fractions. Some bio-chemical parameters are immediately measured on site from the fresh samples, while others can be performed later in the laboratory from stabilized and/or frozen sample. The measurements are used to evaluate the variability of the cloud water composition that depends on both season and air mass origin.

410

Cloud chemical measurement:

The pH is determined immediately after sampling. Main inorganic cations (Na^+ , NH_4^+ , K^+ , Mg^{2+} , Ca^{2+}) and anions (Cl^- , NO_3^- , SO_4^{2-} , PO_4^{3-}) as well as short chain carboxylic acids (formate, acetate, succinate, oxalate) are measured by ion chromatography (IC). An analyzer measuring the total organic carbon concentration is used to estimate the organic matter present in cloud water. Hydrogen peroxide (H_2O_2), a strong oxidant in the cloud water, is determined by spectrofluorimetric quantification method (Li et al., 2007). The concentration of Fe(II) and Fe(III), a key parameter for the cloud water oxidative capacity evaluation (Deguillaume et al., 2005), is determined by spectrophotometric method after chemical complexation (Stookey, 1970).

420

More recently, the analysis of the chemical composition of the cloud waters sampled at the PUY has been improved with the quantification of 16 amino acids (AAs) determined using a new complexation method coupled with high-performance liquid chromatography (HPLC) (Bianco et al., 2016); the concentrations of 33 metal elements have been determined using



Inductively Coupled Plasma Mass Spectrometry (ICP-MS) (Bianco et al., 2017). The oxidative capacity of the cloud water has also been evaluated following the hydroxyl radical (HO^\bullet) formation rates during the irradiation of cloud waters under sun-simulated radiation (Bianco et al., 2015).

Finally, ultrahigh-resolution mass spectrometry has been recently used to get a better identification of the dissolved organic compounds. Using GCxGC-HRMS technique, more than 100 semi-volatile compounds were detected and identified (Lebedev et al., 2018). Among them, phenols and phthalates that are strong pollutants were quantified. Ultrahigh-resolution Fourier-transform ion cyclotron resonance mass spectrometry (FT-ICR MS) has also been used to identify a wide spectrum of organic compounds (up to 5000 assigned molecular formula) that have been shared into several classes depending on their H/C and O/C ratio (Bianco et al., 2018, 2019a).

Cloud biological measurement:

Since 2003, microorganisms in cloud waters and their activity are also investigated (Amato et al., 2005; Väitilingom et al., 2012). Each cloud water sample is collected under sterile conditions and microbiological parameters such as biomass, biodiversity and biological activity are measured. Total cells are counted using epifluorescence microscopy (before 2010) or by flow cytometry. Bioluminescence is used to quantify adenosine triphosphate (ATP) as a marker of the whole metabolic activity. Living cultivable microorganisms (bacteria and fungi) are generally investigated as well, by plating samples on nutritive media and then isolated and identified against databases by 16S rRNA gene sequencing (Amato et al., 2007b; Väitilingom et al., 2012). This allows the isolation of microorganisms from the cloud water, and their interaction with atmospheric chemical compounds (Amato et al., 2007a). Now more than 1000 microbial strains are available for in-lab experiments and for biotechnological applications. Recently, molecular biological techniques based on DNA and RNA have been developed to study microbial diversity and activity in clouds (Amato et al., 2017, 2019).

5.4.2 Wind tunnel

Located at PUY, the wind tunnel is a unique national facility that operates under natural atmospheric conditions (cloudy conditions or not). It was built and installed in 2010 during the renovation of the station. The wind tunnel (Figure 6e) has an open circuit configuration with an entrance located on the west side of the chalet facing prevailing winds. The three-phase electric motor (132 kW) generates a variable air flow up to $17 \text{ m}^3 \text{ s}^{-1}$ (variable and controlled speed). Depending on the type of application, two interchangeable rectangular section tubes allow different maximum air velocity, depending on the objective: the tube with a section of $250 \times 320 \text{ mm}$ and a length of 600 mm allows a maximum speed 120 m s^{-1} , the section of $540 \times 640 \text{ mm}$ and of length of 2000 mm allows a maximum speed 52 m s^{-1} .

The wind tunnel offers several applications:

- for scientific issues: development of original methodologies and equipment for cloud and aerosol *in-situ* aircraft observations for studies on cloud / chemistry / climate interactions,



- 455 • for technological issues: test and validation of airborne instruments; the wind tunnel has been used for example in May 2013 for an evaluation campaign of optical sensors for cloud microphysical measurements (Guyot et al., 2015). The wind tunnel is integrated in validation procedures of airborne microphysics probes,
- for industrial applications: the wind tunnel has been used for studies of aircraft elements in icing conditions in the context of flight certifications, or at the requested of the aviation industry.

460 5.5 Precipitation, meteorology, dynamics

CO-PDD is a sustainable site for the observation of precipitation at the scale of the urban basin of Clermont-Ferrand since 2006. For this purpose, a combination of RADARs are operating at different frequencies in the K and X band, providing the size spectra of hydrometeors and spatial distribution of reflectivity, as well as optical disdrometers and a network of rain gauges. The dynamical and meteorological context is characterized using *in-situ* and remote sensing measurement of wind, 465 temperature and humidity.

5.5.1 *In-situ*

Meteorological parameters:

The meteorological context of CO-PDD is completed by ground level meteorological stations and sonic anemometers operating continuously at all the measurement sites of CO-PDD. Near ground humidity measurements are available at 470 Cézeaux since 2002 and at PUY since 1995. The meteorological sensors of the Cézeaux and puy de Dôme sites are Vaisala HMP45 (HUMICAP 180 humidity sensor and PT100 temperature sensor). The accuracy and other technical specifications are available on the Vaisala manufacturer's website (<https://www.vaisala.com/sites/default/files/documents/HMP45AD-User-Guide-U274EN.pdf>).

475 *Raindrops size distribution:*

Parsivel² is an optical disdrometer commercialized by the OTT Company and designed to individually measure the diameter and fall speed of the rain drops. This measurement is made when drops intersect a laser beam having a final sampling surface of 54 cm². The diameter of droplets is estimated from the decrease of the intensity of the laser beam received by a photoelectric diode, and the fall speed is estimated by the time taken by the drop to cross the beam. Two Parsivel² 480 instruments are deployed at Aulnat and Opme, in complement with a network of classical rain gauges and in conjunction with MRR's in order to provide continuous DSD profiles from the ground up.

Full Sky imager and webcam cameras:

Two CO-PDD webcams are in operation, one at Cézeaux looking towards PUY and the other at PUY looking towards 485 Clermont-Ferrand area. These are Axis P1343 high performance cameras, and widely used in daytime and nighttime video surveillance. They capture a 600 × 800 pixels image every ten minutes in the compressed JPEG format. More technical



details on the cameras are available on the Axis manufacturer's website (<https://www.axis.com/en>). In addition, an full sky imager is in operation at Cézeaux since December 2015. This is an EKO SRF-02 camera, a fully automatic imaging system that captures 2 mega-pixels JPEG images of the total sky every two minutes at two different time exposures. When sky images are captured, cloud fraction is automatically calculated by the software, which gives much flexibility and functions to define the area of interest by horizon masking. The SRF-02 is connected to a computer network through the standard Ethernet interface. The full Sky imager is equipped with an air pump and a drying cartridge. All sky images are processed with the ELIFAN algorithm which aims at estimating the cloud cover amount (Lothon et al., 2019).

5.5.2 Remote sensing

Rain spatial distribution:

A X band local area weather RADAR is operated in order to provide 2-D reflectivity maps. The original system is a modified navigation RADAR designed by the University of Hamburg and the Max Planck Institute for Meteorology and has been operated in Clermont-Ferrand since fall of 2006. The frequency of this system is 9410 MHz and the current emitted peak power 24 kW. The antenna is an off-set parabola with a diameter of 90 cm to define a suitable pencil beam for precipitation observation. Records are accumulated over successive rotations of the antenna which has a scan rate of 24 revolutions per minute. Another X band RADAR system commercialized by the ELDES Company (WR-10 X) has been purchased in 2011 and installed on board a mobile trailer. This RADAR operates at the same frequency, with an emitted peak power of 9.5 kW, and a 70 cm diameter center feed antenna. As opposed to the previous system which operates plan position indicator (PPI) scan at a fixed pre-set elevation, the ELDES RADAR can perform multiple elevation volume scans as well as range height indicator (RHI) scans. The typical operation mode for the two RADAR systems corresponds to below 1 minute time integration and below 100 m range resolution with a maximum range between 20 and 36 km according to experimental and weather conditions. These RADAR systems have been involved in the COPS (Convective Orographically-driven Precipitation Study), (Hagen et al., 2011; Van Baelen et al., 2011; Wulfmeyer et al., 2011) and HYMEX (HYdrological cycle in Mediterranean Experiment) (Zwiebel et al., 2016) international campaigns. In 2019, due to technical problems, the older RADAR has been removed from the Cézeaux platform and replaced with the ELDES system.

The two MRRs (Micro Rain RADAR) in operation at Opme and Aulnat are K-band (24.1 GHz) vertical Doppler FMCW RADARs commercialized by the METEK Company. They allow the investigation of the vertical microphysical structure of precipitation. Measurements from the retrieved reflectivity and Doppler velocity profiles make it possible to reconstruct the profiles of rain rate and drop size distribution through drop sorting with the Atlas relationship between drop size and fall speed (Atlas et al., 1973), over 32 range gates with 100 m vertical resolution up to 3000 m every 10 s. The spectral reflectivity is dynamically analyzed to estimate and remove the noise, and the attenuation is corrected along the path by using an improvement of the Hitschfeld and Bordan algorithm (Tridon et al., 2011). The peak power is 50 mW, the sampling frequency is 125 kHz and the antenna diameter is 60 cm.



520 *Wind profiles:*

Wind profiling RADARs use the Doppler frequency shift of signals scattered from atmospheric turbulence to monitor wind profiles. One system is operating at Opme in the VHF band (45 MHz), since 1999. The antenna field is made of two perpendicular sets of 60 m coaxial–collinear lines fed with or without fixed delay, enabling the RADAR beam to be successively pointed vertically, and in four oblique angles, depending on a control sequence. This allows the measurement of the time evolution of the horizontal and vertical wind profiles from 2 to 12 km a.s.l. with a vertical resolution of 375 m (Baray et al., 2017).

To complete the wind profile monitoring of the lower troposphere, a refurbished RADIANT prototype system has been in operation at Aulnat, near Cézeaux, since 2014. This profiler is based on the same principle that the VHF wind profiler, but it is operated in the UHF band. The micropatch antenna of 2.8×2.8 m is controlled sequentially in 5 directions. That allows the measurement of the time evolution of the vertical and horizontal wind from 500 to 3300 m a.s.l. with a vertical resolution of 100 m.

H₂O profiles and columns:

As mentioned in Section 5.1.2, the LIDAR system in operation at Cézeaux is equipped with Raman channels for nitrogen and H₂O, providing vertical profiles of water vapor from 1 to 10 km of altitude.

Since the 1990's, the GPS (Global Positioning System) has proven to be an autonomous, all-weather and continuous system for the measurement of atmospheric water vapor (Bevis et al., 1992). The GPS, GLONASS (GLOBAL NAVIGATION Satellite System) and GALILEO satellite constellations signals are collected by ground based receivers. With respect to propagation in a vacuum, the signal traveling between a GPS satellite (altitude of 20200 km) and a ground-based receiver is delayed by the atmospheric constituents (dry air, and water vapor). The zenithal wet delay, due mainly to water vapor abundance, can be estimated from the difference between the total atmospheric zenithal delay and its hydrostatic term, i.e., the zenithal hydrostatic delay, or so-called dry delay, which depends on the total weight of the atmosphere above. The zenithal wet delay is converted into the integrated water vapor column with a good accuracy, using surface temperature and empirical formulas (Bevis et al., 1992). GPS receivers are in operation at Cézeaux, PUY and Opme. Set at different altitude levels, they allow the monitoring of the water vapor evolution in the different corresponding atmospheric layers sampled.

5.6 Radionuclides

Man-made and cosmogenic radionuclides attached to aerosols are studied as part of the French Observatoire Permanent de la Radioactivité (OPERA program) of the “Institut de Radioprotection et de Sûreté Nucléaire” (IRSN). Anthropogenic and naturally occurring radionuclides are monitored on a monthly basis in rainwater sampled at Opme. Aerosols are also sampled on a weekly basis at PUY since 2005 and Opme since 2006. PUY is one of the two highest radionuclide monitoring stations in France.



Detection of radionuclides at trace levels requires high sampling volume (several tens of liters) or collection surface (1 to 3 m²). The summit is equipped with a high volume sampler (max sampling rate of 700 m³ h⁻¹) since 2010 and using an electret polypropylene fiber filter to ensure high collection efficiency (minimum of 95% for 30 nm diameter). Aerosol filters are analyzed by gamma spectrometry on low-background high-purity Germanium (HPGe) detectors in an underground laboratory. Another cloud water collector is deployed at PUY to collect radionuclides. A Caltech type cloud droplet sampler is used to collect high volume in order to exceed the detection limits. Up to 80 liters can be sampled on a monthly basis. The sampler is equipped with heating rods to allow sampling in winter conditions using sampling-heating cycles. Radionuclide characterization at the PUY strengthens the European monitoring of airborne radioactive contamination at high altitude as for instance at the Sonnblick, Jungfraujoch or Zugspitze stations which play an important role in the knowledge of trans-boundary dispersion of radioactive plumes, such as after the Fukushima accident or during European-scale events of unexpected radionuclides in the atmosphere (Masson et al., 2016).

6 Main scientific results

6.1 Trace gases

An increase of anthropogenic greenhouse gases (GHG) concentrations is observed in the atmosphere, leading to a modification of their natural cycles and to a strong increase in atmospheric radiative forcing. Accordingly, the concentrations of CO₂ have regularly increased since the start of measurements at PUY (Figure 7). The average CO₂ mole fraction has increased from 370 ppm in November 2010 up to 410 ppm in November 2018 (+11%). This is consistent with observations at other locations (example: Mauna Loa 409.5 ppm, obtained at an altitude of 3400 m in the remote northern subtropics, November 2018). At the same time, the mean mole fraction of CH₄ has also increased from 1.850 ppm to 1.950 ppm during the same period (not shown). Reactive gases concentrations such as ozone have, however, decreased slightly but not significantly over the past 20 years (-0.1±1.2 ppbv/decade, Figure 8). Expected marked seasonal variations (more O₃ in summer, less in winter due to photochemistry) are in line with observations in Europe since 1990 (Gilge et al., 2010; Jonson et al., 2006), while its primary precursors like NO_x has significantly decreased (not shown). This feature is consistent with the ozone trend reported at surface stations within the EMEP network between 1990 and 2012. Changes in long-range transport, a reduced titration by NO due to less NO_x availability and higher biogenic emissions in a warming climate could explain these trends (Colette et al., 2016). On the contrary, sulfur dioxide have dropped significantly in the last 15 years (-0.23±0.05 ppbv decade⁻¹) due to the reduction of its primary emission. The monitoring of NMHC is too recent does not allow to derive multi-year trends but shows the systematic presence of major anthropogenic and biogenic NMHC with levels in the same range than the ones reported at European GAW stations like Monte Cimone and Hohenpeißenberg stations (Wang et al., 2019). A 3 years (July 2010 - July 2013) analysis of GHG measurements has been performed using a gas chromatograph system located at PUY (Lopez et al., 2015). The analysis of the 3-years atmospheric time series revealed how the planetary boundary layer height drives the concentrations observed at PUY. Radionuclide measurements are used to



determine the boundary layer / free tropospheric conditions. The CO₂ surface flux are estimated and revealed a clear seasonal cycle, under the influence of plant assimilation, and burning of fossil fuel.

6.2 Aerosol

Studies of microphysical, chemical and dynamical atmospheric processes are carried out using CO-PDD measurements. They cover the whole life cycle of aerosol particles from their formation by nucleation from gaseous precursors, chemical processing during transport, activation to cloud droplets to washout from precipitation.

The variability of atmospheric aerosol at PUY show a marked seasonal variation with a maximum during the summer, which is contrary to what is usually observed at low altitude sites. A daily cycle is also very clear, with peak concentrations during the day. These seasonal and daily variations can be explained by a combination of factors including a fundamental role of the dynamics of the planetary boundary layer and its exchanges with the free troposphere, as well as a non-negligible impact of nucleation (or new particle formation (NPF) events) on the particle size distribution (Venzac et al., 2009). During the day, the boundary layer (BL) height increases until reaching PUY, transporting at altitude the aerosols emitted from the surface. This vertical transport by convective mixing is more marked in summer than in winter. At night, the concentrations are more representative of the free troposphere (FT) / residual night layer (RL), and the database acquired for several years provides particle size spectra of background air masses. It is clear that the nocturnal residual layer is largely influenced by the diurnal boundary layer as evidenced by the seasonal variability of the concentrations persisting at night. A more detailed segregation of BL/FT air masses using a set of measurements and models outputs shows that the size distribution actually keeps the air mass type signature even in air masses transported in the FT for more than 75 hours (Farah et al., 2018).

The frequency of new particle formation events is on average 30% of the measurement days (Rose et al., 2013; Venzac et al., 2007), which is a relatively high frequency compared to most European low-troposphere environments (Manninen et al., 2010). A key question is to characterize the vertical extension of these new particle formation events. Size distribution measurements performed simultaneously at PUY and OPME, coupled with the atmospheric dynamics captured by the LIDAR located at Cézeaux show that for over 45% of the time, NPF events are occurring at high altitude while not occurring at low altitude, mostly when the PUY station is close or within the lower FT while the remaining observation show that NPF occurs over the entire atmospheric boundary layer (Boulon et al., 2011). This enhanced NPF frequency at high altitude is observed despite the fact that clouds, often found at PUY, are inhibiting the NPF processes as they represent a large condensation surface that acts as a sink for aerosol embryos and condensable gases (Venzac et al., 2007).

Specific measurements in the free troposphere show that the process of forming neutral clusters dominates over the formation of ionized particles (Rose et al., 2015), but overall ion induced nucleation is promoted at high altitudes compared to low altitudes (Sellegrri et al., 2019).

Observations of the aerosol chemical fractions further improved our knowledge of the sources and processes of aerosol transformation in the atmosphere. We find that anthropogenic emissions have a limited impact on PUY measurements, making PUY representative of a rural background site. The organic compounds represent a large fraction of the aerosol mass



at aerosol diameters less than 400 nm observed at PUY (Freney et al., 2011; Sellegri et al., 2003b). The seasonality of aerosol mass is similar to the one found for aerosol number, showing highest mass concentrations measured during the spring and summer months and lowest concentrations during the winter months (Bourcier et al., 2012b). In particular, the organic fraction is higher in summer because of additional sources of secondary organic carbon at altitude with respect to the boundary layer in summer. The organic aerosol detected at PUY can be broken down into three fractions of different origins: a dominant fraction of oxygenated semi-volatile compounds representative of aged aerosols and transported over long distances, a fraction of organic compounds from biomass combustion, significant in winter, and a fraction of primary organic which is minor (Freney et al., 2011).

One of the impacts of aerosol particles on the climate is that it scatters and absorbs solar and telluric radiation. These interactions depend on the concentration, size and chemical composition of the atmospheric aerosol, but they can be directly measured in terms of diffusion coefficient and absorption coefficients. The climatology of these scattering and absorbing properties shows that, quite logically, compared to the results presented previously, the height of the boundary layer strongly influences the optical properties of the aerosol at puy de Dôme, since it influences the concentrations in number, mass concentrations and chemical composition. This influence is reflected in clear daily and seasonal variations in optical properties, when considering the whole long term data set of optical properties. In particular, the general trend is a significant decrease of the daytime aerosol diffusion coefficient during summer and autumn (Pandolfi et al., 2018). This trend is in line with aerosol mass (PM) decay observed at European level, in relation to SO₂ emission regulations. *In-situ* optical data were also used to evaluate aerosol remote sensing retrievals. *In-situ* measurements of aerosol optical and size properties measured at PUY can be combined with integrated sun-photometer measurements and LIDAR profiles to assess the accuracy of inversion algorithms for retrieving aerosol size distributions, showing a fairly good agreement between *in-situ* and column average aerosol size distribution when the structure of the atmosphere is taken into account (Chauvigné et al., 2016).

In order to evaluate both the climate and health impacts of particles in the atmosphere, it is essential to know the quantity of water that the aerosol particles contain at a given relative humidity level (i.e., hygroscopicity). Compared to measurements made at other elevation sites, the hygroscopic properties of the aerosol sampled at PUY are intermediate between that of the aerosol sampled at higher altitudes in the Alps (Jungfraujoch, 3580 m a.s.l., Switzerland) (Sjogren et al., 2008), and aerosols sampled at a lower altitude at Great Dun Fell (848 m a.s.l., England) (Svenningsson et al., 1997), or Kleiner Feldberg (878 m a.s.l., Germany) (Svenningsson et al., 1994). Lower-elevation sites contain a larger fraction of hydrophobic aerosols from the lower layers of the atmosphere, and higher elevation sites or ocean-influenced air masses contain a larger fraction of highly hygroscopic aerosols (sea salts). This is reflected in the seasonal variation of the aerosol hygroscopicity at the PUY station, even though the inter-annual variability is high (Holmgren et al., 2014).

Regardless of the air mass type, the moderately hygroscopic particles (hygroscopic growth factor close to 1.4) dominates the entire aerosol number concentration, illustrating the effect of ageing of the aerosol during transport.

Lastly, CCN measurements performed at PUY show that CCN concentrations are highest in continental air masses compared to oceanic air masses, because these air masses contain higher particles number concentrations, and also a higher proportion



of inorganic (hence hygroscopic) compounds. The aerosol activation diameter at PUY is generally close to 100 nm at the super-saturation of 0.24%, and the number concentration of particles larger than 100 nm is a fairly good approximation of the number of cloud droplets (Asmi et al., 2012). The mixing of the aerosol is however influencing the way each chemical component is entering cloud droplets. It has been shown that the activated fraction of inorganic aerosol particles is 0.76 for 200 nm particles, and 0.93 for 500 nm particles, while it is only 0.14 for organic species at all sizes of particles (Sellegrì et al., 2003a). It was also found that elemental carbon (EC) has a higher activation fraction than organic carbon. These results suggest that inorganic and organic species are externally mixed, while EC has likely experienced internal mixing with inorganic species during the course of transport to the site.

6.3 Cloud

In a similar way as for the atmospheric aerosol, cloud studies, from the mechanisms driving the activation of cloud droplets and the cloud microphysical properties, to the in-cloud chemical and biological processes and their impact on atmospheric chemistry have been among the main topic studied at puy de Dôme since several decades. Clouds are frequently observed at the PUY station, in liquid, supercooled or mixed-phase conditions. The instrumental deployment including wind-tunnel, counter-flow virtual impactor, cloud droplet collectors allows to study the different phases of clouds separately.

Cloud droplets are efficient scavengers of chemicals resulting from the aerosol particles acting as cloud condensation nuclei and also from the dissolution of soluble species transferred from the gas phase. The liquid phase of clouds is a particularly reactive media, influencing the life-cycle of many key atmospheric compounds. Cloud water therefore contains a myriad of primary and secondary chemical compounds from both natural and anthropogenic origins that can react, producing additional secondary products that can return to the gas or aerosol phases upon cloud evaporation.

Cloud chemistry studies at puy de Dôme started early 2000 with direct measurements of the scavenging efficiencies of aerosol particles and the main organic and inorganic gases both for liquid and mixed-phase clouds (Laj et al., 2001; Sellegrì et al., 2003a, 2003b; Voisin et al., 2000) These works demonstrated that equilibrium predicted by thermodynamics cannot explained the observed concentrations. These specific experiments were completed by :

- addressing a long-term variability approach in 2004 and 2014 (Deguillaume et al., 2014; Marinoni et al., 2004),
- the innovative dimension of biological processes (Amato et al., 2005),
- the recent use of high resolution mass spectrometry to address the complex organic molecular characterization (Bianco et al., 2018, 2019a).

The PUY station is, indeed, an ideal site to collect cloud samples over long time periods and to characterize them chemically (see Section 5.4.1). During their atmospheric transport, air masses arriving at PUY are enriched by chemical compounds emitted by various sources. This leads to a specific signature observed in the cloud water chemical composition. This long-term monitoring of the chemical composition of cloud water allows to classify clouds into various categories (highly marine, marine, continental and polluted) that serve to define a chemical scenario for modeling studies (Deguillaume et al., 2014). For this, multivariate statistical analyses were performed considering the concentrations of main inorganic ions and pH; the



back-trajectories of the air masses that reach the PUY station for each cloud event were also calculated to confirm the
 685 classification (Bianco et al., 2018). This cloud database has been recently complemented by measurements of trace metals
 that help to evaluate the impact of anthropogenic and natural sources on the cloud and to better discriminate the origin of the
 air masses (Bianco et al., 2017).

In parallel to cloud chemical composition, microorganisms present in clouds (bacteria, fungi) are studied systematically at
 PUY since 2003 (Section 5.4.1). This long term observation of cloud biological composition is a unique worldwide database.
 690 Main sources of microorganisms are associated with continental emissions, more specifically vegetation. Few genera
 dominate the pool of cultivable microorganisms: for bacteria, for example, *Pseudomonas* and *Sphingomonas*
 (Proteobacteria) are frequently detected. The recurring presence of certain microbial genera reveals that vegetation is one of
 the major sources, which could also result from the development of strategies of specific aerosolisation or properties
 compatible with their survival in clouds (Joly et al., 2015; Vaitilingom et al., 2012). Microbial concentrations reach values of
 695 roughly 10^4 - 10^5 bacteria per milliliter and 10^3 - 10^4 fungi and yeasts per milliliter in cloud water. Working directly on
 microorganisms isolated from cloud waters, it has been shown that they are able to synthesize molecules such as surfactants
 that modify the CCN activity (Renard et al., 2016) or siderophores that chelate iron in cloud waters and thus potentially
 impact the chemistry of the atmospheric aqueous phase (Passananti et al., 2016; Vinatier et al., 2016). The presence,
 abundance and variability of ice nucleation active biological particles and microorganisms were also studied at PUY and
 700 Opme stations (Joly et al., 2013, 2014; Pouzet et al., 2017). Biological ice nuclei are known to induce freezing at elevated
 temperature ($>-10^\circ\text{C}$) (Joly et al., 2013) but their abundance in the atmosphere has been poorly investigated. The number of
 biological ice nuclei relative to the total number was estimated at 92% of samples between -6 and -8°C and at 65% at -10°C
 (Joly et al., 2014) for cloud water samples collected at PUY in contrasted environmental conditions. Recently, in order to
 better understand microbial life conditions in clouds and its eventual impacts, molecular studies were conducted. An
 705 important biodiversity including active microbial groups was depicted by high throughput sequencing (Amato et al., 2017).
 Their metabolic functioning was explored by metagenomics / metatranscriptomics approaches (Amato et al., 2019). The
 results demonstrated that microorganisms face oxidants, osmotic shocks and cold in clouds, which potentially impacts cloud
 physics and chemistry by acting on the oxidant capacity, iron speciation and availability, and the carbon and nitrogen
 atmospheric budgets.

710 The cloud medium allows complex transformations of chemical compounds by both photochemical and biological processes.
 Respective efficiencies of those transformations working directly on the cloud medium have been intensively studied in this
 last decade. The oxidative capacity of cloud waters sampled at PUY has been investigated during three field campaigns from
 2013 to 2014. It was demonstrated that hydroxyl radical (HO^\bullet) production in the aqueous phase is efficient and mainly due to
 the photolysis of hydrogen peroxide (Bianco et al., 2015). This confirms previous measurements at the PUY station where
 715 H_2O_2 was monitored (Marinoni et al., 2011). H_2O_2 showed diurnal variation, demonstrating its photo-reactivity, and also a
 dependence on the air mass origin. Abiotic pathways, such as HO^\bullet mediated mechanisms, compete with biotic degradation.
 Microorganisms in cloud water are metabolically active and can metabolize organic compounds that are used as nutrients



(Bianco et al., 2019b; Vaithilingom et al., 2011, 2013). They are also able to degrade pollutants such as phenols (Lallement et al., 2018b). Moreover, they interact with reactive oxygen species, thus playing another role in cloud chemistry: they destroy oxidants that can potentially damage cells, reducing the concentration of precursors (H_2O_2 in particular) of reactive oxygen species (Vaithilingom et al., 2013; Wirgot et al., 2017). However, the endogenous microflora was not shown to impact the steady state hydroxyl radical concentrations (Lallement et al., 2018a).

All those degradation processes need to be evaluated and compared in the frame of the cloud system. For this a new cloud chemistry model called CLEPS (Cloud Explicit Physico-Chemical Scheme) has been recently developed (Mouchel-Vallon et al., 2017) allowing the description of the oxidation of inorganic and organic compounds in the gas and aqueous phases, as well as the mass transfer between these two phases. This model has been recently evaluated towards the long term observations of the aqueous phase composition of the clouds sampled at PUY (Rose et al., 2018).

6.4 Water vapor and rain

The water is naturally present in the atmosphere in all three physical states: gas (water vapor) in the atmosphere, solid ice and snow, and liquid water (liquid clouds and rainfall). The atmospheric water vapor has a complex life cycle, which includes vertical and horizontal transport, mixing, condensation, precipitation and evapotranspiration. The understanding of cloud processes and precipitation from the local to synoptic scales involves a finely described multi-scale interaction between water vapor, cloud hydrometeors and precipitation, and their dynamics and radiative properties.

The GPS technology combined with meteorological measurements allows to continuously measure the integrated water vapor content in the atmosphere with a high temporal resolution. Having stations at different altitudes but within a limited spatial range to document the vertical variability of atmospheric water vapor has shown that the urban layer exhibits somewhat constant water vapor content, and the major water vapor variations occur in the upper troposphere level, in particular in the presence of westerly flows that bring elevated water vapor content over the mountain ridge (Van Baelen and Penide, 2009). GPS stations have been installed in Opme, PUY and Cézeaux, and are currently operating, allowing studies on the relationship between water vapor and rainfall (Labbouz et al., 2013). A recent study based on 5 years of measurements of integrated water vapor content by GPS, mixing ratio of water vapor at the surface by humidity sensor and rainfall rate by rain gauges and disdrometers showed a statistical link between these various parameters, and more precisely that in 76% of the cases, a peak of water vapor precedes that of rain by 20 min. The wetter the atmosphere, the greater the precipitations and the temporal delay are important (Labbouz et al., 2015). An analysis of decadal *in-situ* and remote sensing observations of water vapor based on the measurements at CO-PDD make it possible to document the variability, cycles and trends of surface and tropospheric water vapor at different time scales and the geophysical processes responsible for the water vapor distributions (Hadad et al., 2018), showing that the annual cycle of water vapor is clearly established for the two sites of different altitudes and for all types of measurements. Cézeaux and PUY present almost no diurnal cycle, suggesting that the variability of surface water vapor at this site is more influenced by a sporadic meteorological system than by regular diurnal variations. The vertical dimension given by the LIDAR and GPS measurements showed that the LIDAR



climatological profiles of water vapor present the same annual cycle but a larger variability than satellite profiles (COSMIC-FORMOSAT and AQUA-AIRS). The X band RADARs have been extensively used in international campaigns such as COPS and HYMEX to study the interaction of convective rain with water vapor, in conjunction with GPS observations (Labbouz et al., 2013; Planche et al., 2013; Van Baelen et al., 2011), or orography, in conjunction with MRR (Zwiebel et al., 2016). The local synergy of simultaneous X-band RADAR and rain gauge measurements based on innovative geostatistical methods has also been used to improve the fine mapping of rainfall (Seck and Van Baelen, 2018). This geostatistical technique allowed, for example, an improvement of 54% in terms of bias reduction for kriging.

Finally, the concentration of ice nucleating particles in precipitation has been measured in rain samples at Opme during a more than one year period, showing variability over two orders of magnitude at a given temperature. The data support a natural link with hydrological cycle, as well as a strong impact of human activities on the role of INP as triggers of precipitation (Pouzet et al., 2017).

6.5 Dynamics and long range transport of radionuclides

In the context of a changing climate, it is of primary importance to be able to detect and quantify changes in GHG, but also to connect these changes to the different atmospheric compartments in order to identify the dynamical links and the strength of their exchanges. Jet streams are strong zonal winds in the upper troposphere which play an important role on the dynamical coupling between the stratosphere and troposphere, and which are also likely to induce long range transport of large quantities of atmospheric constituents (gas and aerosol). The analysis of the 15 years data of the Opme VHF profiler (1999-2014) compared with similar series at Lannemezan (Southern France), established the climatological behavior of tropospheric wind, which reveals dominant westerly high tropospheric winds with a maximum speed in winter of 22 m s^{-1} at the altitude 9 km (Baray et al., 2017). This predominance of the westerly direction is due to upper tropospheric jet streams, strong winds at upper tropospheric altitudes which, in the most intense cases, exceed 50 m s^{-1} , can be at the origin of stratosphere- troposphere exchanges. The jet stream shows a clear seasonality, with a predominance in winter (3 to 10% of hourly profiles) and a minimum in summer (less than 1%), and a decadal trend ($+ 1.6 \pm 1.2\%$ per decade). These results are corroborated by the analysis of radionuclides (Beryllium-Sodium report) and the analysis of the Lannemezan upper tropospheric wind data series.

The presence of radionuclides in aerosol and rain has also been investigated (Bourcier et al., 2012a). Measurements were conducted at three sampling sites located at different altitudes during two years, both in the rain and aerosol phases. The rain was sampled at Opme (boundary layer site) while the aerosol particles were collected at two different altitudes (Cézeaux and PUY), which allow a better characterization of the vertical atmospheric column being washed out. Various chemical analyses were performed to characterize reactive (NO_3^- , SO_4^{2-} , NH_4^+ and K^+) and inert (^7Be , ^{210}Pb and ^{137}Cs) species transfer from the aerosol to the rain phase. Using the classical washout ratio calculated with the aerosol concentration sampled at the same altitude than the rain collectors, we observed a seasonality of the washout ratio for radionuclides, with higher value in winter and lower value in summer. At PUY, local contamination does not influence the aerosol concentration.



Long-distance transport events of atmospheric constituents can be observed by instruments operating at the CO-PDD site.
785 For example, Cesium isotopes (^{134}Cs and ^{137}Cs) are directly related to nuclear accidents and their concentration in the cloud and rainy waters of PUY and Opme respectively increased by a factor of 40 during the Fukushima accident in March 2011 (Masson et al., 2015). Over the following weeks, concentrations decreased more slowly in cloud water than in rainwater, and more slowly in rainwater than in aerosol sampling. ^{134}Cs was detected in the aerosol phase, in the rain and in the cloud water for 3 months, 11 months and 18 months respectively, after the accident. Recent European-scale detection events of
790 anthropogenic radionuclides (^{131}I , ^{75}Se , ^{106}Ru) were observed in France thanks to the radionuclide monitoring performed in Opme and at PUY (Masson et al., 2015). Besides accident situations, routine comparison of the ^{137}Cs results at the summit and in Opme makes it possible to highlight the presence of sporadic high-altitude Saharan dust intrusions.

7 Conclusions and future plans

The puy de Dôme is a century-old meteorological observation site, and CO-PDD in its present form has now more than
795 twenty years of microphysical, chemical and remote sensing measurements. CO-PDD is devoted to the long-term atmospheric survey in the context of climate change, and offers a unique instrumentation and dataset to document the complex connections linking precipitation and radiation, but also gases and particles clouds interactions. This allows CO-PDD to play an active role in European infrastructures such as ACTRIS or ICOS. Recent instrument acquisitions funded through regional, national, and European projects continue to strengthen the observation and research capacity of CO-PDD
800 and will allow in the future to:

- continue to respond to the scientific air quality and climate change key questions, and to provide data available for the scientific community,
- develop new research activities, especially for linking the different atmospheric compartments.

For example, the multiphasic organic composition (MOCCA) instrument (PTR-ToF-MS by Ionicon) currently under
805 development will help to understand the evolution of atmospheric particles as they are formed from different gas phase precursors, react and grow in the atmosphere, prior to being scavenged by cloud. This new platform will be operational at the puy de Dôme station in 2020 to document the gas/aerosol/cloud organic speciation. This multiphasic organic composition instrument (MOCCA) is composed of a PTR-ToF-MS 6000x2 (Ionicon) coupled with a fast GC to directly sample and analyze the volatile organic compounds (VOC) (including biogenic VOC and Oxygenated VOC), with an aerosol inlet
810 (CHARON), particle Inlet to directly sample and analyze the chemical composition of atmospheric sub- μm particulate organic matter. A separate head-space sampler is fitted to analyze cloud water samples.

The synergy of cloud and MRR RADARs will allow the monitoring of the cloud lifecycle and corresponding rain structure as well as to observe the cloud to rain transition with a high spatial and temporal resolution. Two hydrometeor RADAR instruments will in 2019 or 2020 for the study of clouds and precipitation: a pulsed cloud RADAR at 35 Ghz and a vertical
815 meteorological RADAR profiler at 24 Ghz to obtain the Doppler spectra of hydrometeors between 15 m and 6 km. These



instruments will be first deployed at a site near the Aydat Lake area (12 km south of PUY) to study the microphysical and thermodynamical characteristics of precipitating clouds in relation to the biological and physico-chemical composition of cloud water, and linking these properties with the subsequent impact on terrestrial and aquatic ecosystems. Afterward, these instruments will operate on a routine basis at the Opme or Cézeaux site and integrate in the framework of CO-PDD.

820 Finally, the characterization of bioaerosols which are potentially important to organic aerosols in the atmosphere, and play an active role as both cloud condensation nuclei and ice nuclei, providing us with a new means to understand their sources and links with the cloud system (as CCN for example). Biological aerosol particles are also important in the context of air quality studies and health effects research. Recently, a bioaerosol counter (“WIBS-NEO”, DMT, USA) has been acquired. This fluorescent aerosol particle size spectrometer has been built for real-time detection of bio-aerosols. This instrument will
 825 provide detailed information (detailed size, asymmetry factor) on atmospheric bacteria, molds, pollen and other bioaerosols. Three UV wavebands have been selected to optimize detection of common bioaerosols (tryptophan and NADH). It has been installed at the PUY station since October 2018 and data analysis is ongoing.

These new instruments will enable CO-PDD to be an important element of the French and European atmospheric research landscapes in order to :

- 830 • respond to current scientific issues on processes characterization and long-term monitoring,
- maintain and develop the potentialities for hosting external teams (transnational access),
- continue to export the instrumental expertise on other sites (e.g., *in-situ* measurements of the Maïdo station, Indian Ocean, southern subtropics),
- constitute an efficient tool for early detection of atmospheric hazards (e.g., pollution peaks, volcanic eruptions,
 835 forest fires, nuclear accidents).

Acknowledgments

CO-PDD is an instrumented site of OPGC observatory and LaMP laboratory, supported by the Université Clermont Auvergne (UCA), by Centre National de la Recherche Scientifique (CNRS-INSU) and by the Centre National d'Etudes Spatiales (CNES). In addition, some instruments and operations have been founded by Institut de Radioprotection et de
 840 Sûreté Nucléaire (IRSN) and Commissariat à l'Energie Atomique et aux énergies alternatives (CEA), Région Auvergne and Auvergne-Rhône-Alpes, Conseil Départemental 63, Clermont Métropole. The research activities have received funding from the European Union's Horizon 2020 research and innovation programme under grant agreement No 654109 (ACTRIS2 – FP6). The authors also strongly acknowledge the financial support from Fédération des Recherches en Environnement through the CPER founded by Region Auvergne - Rhône-Alpes, the French ministry, ACTRIS Research Infrastructure and
 845 FEDER European Regional funds. Some research projects funded by the French national research agency (ANR) also contributed to the data production of CO-PDD (CHAIN ANR-14-CE01-0003, BIOCAP ANR-13-BS06-0004...).



References

- Amato, P., Ménager, M., Sancelme, M., Laj, P., Mailhot, G. and Delort, A.-M.: Microbial population in cloud water at the Puy de Dôme: Implications for the chemistry of clouds, *Atmospheric Environment*, 39(22), 4143–4153, doi:10.1016/j.atmosenv.2005.04.002, 2005.
- Amato, P., Parazols, M., Sancelme, M., Mailhot, G., Laj, P. and Delort, A.-M.: An important oceanic source of micro-organisms for cloud water at the Puy de Dôme (France), *Atmospheric Environment*, 41(37), 8253–8263, doi:10.1016/j.atmosenv.2007.06.022, 2007a.
- Amato, P., Parazols, M., Sancelme, M., Laj, P., Mailhot, G. and Delort, A.-M.: Microorganisms isolated from the water phase of tropospheric clouds at the Puy de Dôme: major groups and growth abilities at low temperatures, *FEMS Microbiology Ecology*, 59(2), 242–254, doi:10.1111/j.1574-6941.2006.00199.x, 2007b.
- Amato, P., Joly, M., Besaury, L., Oudart, A., Taib, N., Moné, A. I., Deguillaume, L., Delort, A.-M. and Debroas, D.: Active microorganisms thrive among extremely diverse communities in cloud water, *PLOS ONE*, 12(8), e0182869, doi:10.1371/journal.pone.0182869, 2017.
- Amato, P., Besaury, L., Joly, M., Penaud, B., Deguillaume, L. and Delort, A.-M.: Metatranscriptomic exploration of microbial functioning in clouds, *Scientific Reports*, 9(1), 4383, doi:10.1038/s41598-019-41032-4, 2019.
- Anon: The Puy-De-Dôme Observatory, *Nature*, 14(362), 509–511, doi:10.1038/014509a0, 1876.
- Asmi, E., Freney, E., Hervo, M., Picard, D., Rose, C., Colomb, A. and Sellegri, K.: Aerosol cloud activation in summer and winter at puy-de-Dôme high altitude site in France, *Atmospheric Chemistry and Physics*, 12(23), 11589–11607, doi:10.5194/acp-12-11589-2012, 2012.
- Atlas, D., Srivastava, R. C. and Sekhon, R. S.: Doppler radar characteristics of precipitation at vertical incidence, *Reviews of Geophysics*, 11(1), 1–35, doi:10.1029/RG011i001p00001, 1973.
- Baray, J.-L., Pointin, Y., Van Baelen, J., Lothon, M., Campistron, B., Cammas, J.-P., Masson, O., Colomb, A., Hervier, C., Bezombes, Y., Banson, S., Duroure, C., Hadad, D. and Tridon, F.: Case Study and Climatological Analysis of Upper-Tropospheric Jet Stream and Stratosphere–Troposphere Exchanges Using VHF Profilers and Radionuclide Measurements in France, *Journal of Applied Meteorology and Climatology*, 56(11), 3081–3097, doi:10.1175/JAMC-D-16-0353.1, 2017.
- Baray, J.-L., Bah, A., Cacault, P., Sellegri, K., Pichon, J.-M., Deguillaume, L., Montoux, N., Noel, V., Sèze, G., Gabarrot, F., Payen, G. and Duflot, V.: Cloud occurrence at puy de Dôme deduced from an automatic webcam images analysis: Method, validation and comparisons with larger scale cloud parameters, *Atmosphere*, in preparation, 2019.
- Bevis, M., Businger, S., Herring, T. A., Rocken, C., Anthes, R. A. and Ware, R. H.: GPS meteorology: Remote sensing of atmospheric water vapor using the global positioning system, *Journal of Geophysical Research: Atmospheres*, 97(D14), 15787–15801, doi:10.1029/92JD01517, 1992.
- Bianco, A., Passananti, M., Perroux, H., Voyard, G., Mouchel-Vallon, C., Chaumerliac, N., Mailhot, G., Deguillaume, L. and Brigante, M.: A better understanding of hydroxyl radical photochemical sources in cloud waters collected at the puy de Dôme station – experimental versus modelled formation rates, *Atmospheric Chemistry and Physics*, 15(16), 9191–9202, doi:10.5194/acp-15-9191-2015, 2015.
- Bianco, A., Voyard, G., Deguillaume, L., Mailhot, G. and Brigante, M.: Improving the characterization of dissolved organic carbon in cloud water: Amino acids and their impact on the oxidant capacity, *Scientific Reports*, 6, 37420, 2016.



- 885 Bianco, A., Vaïtilingom, M., Bridoux, M., Chaumerliac, N., Pichon, J.-M., Piro, J. L. and Deguillaume, L.: Trace Metals in Cloud Water Sampled at the Puy De Dôme Station, *Atmosphere*, 8, 225, doi:10.3390/atmos8110225, 2017.
- Bianco, A., Deguillaume, L., Vaïtilingom, M., Nicol, E., Baray, J.-L., Chaumerliac, N. and Bridoux, M.: Molecular Characterization of Cloud Water Samples Collected at the Puy de Dôme (France) by Fourier Transform Ion Cyclotron Resonance Mass Spectrometry, *Environmental Science & Technology*, 52(18), 10275–10285, doi:10.1021/acs.est.8b01964, 2018.
- 890 Bianco, A., Riva, M., Baray, J.-L., Ribeiro, M., Chaumerliac, N., George, C., Bridoux, M. C. and Deguillaume, L.: Chemical characterization of cloud water collected at puy de Dôme by FT-ICR MS reveals the presence of SOA components, *ACS Earth and Space Chemistry*, doi:10.1021/acsearthspacechem.9b00153, 2019a.
- 895 Bianco, A., Deguillaume, L., Chaumerliac, N., Vaïtilingom, M., Wang, M., Delort, A.-M. and Bridoux, M. C.: Effect of endogenous microbiota on the molecular composition of cloud water: a study by Fourier-transform ion cyclotron resonance mass spectrometry (FT-ICR MS), *Scientific Reports*, 9(1), 7663, doi:10.1038/s41598-019-44149-8, 2019b.
- Boulon, J., Sellegri, K., Hervo, M., Picard, D., Pichon, J.-M., Fréville, P. and Laj, P.: Investigation of nucleation events vertical extent: a long term study at two different altitude sites, *Atmospheric Chemistry and Physics*, 11(12), 5625–5639, doi:10.5194/acp-11-5625-2011, 2011.
- 900 Bourcier, L., Masson, O., Laj, P., Chausse, P., Pichon, J. M., Paulat, P., Bertrand, G. and Sellegri, K.: A new method for assessing the aerosol to rain chemical composition relationships, *Atmospheric Research*, 118, 295–303, doi:10.1016/j.atmosres.2012.07.020, 2012a.
- Bourcier, L., Sellegri, K., Chausse, P., M. Pichon, J. and Laj, P.: Seasonal variation of water-soluble inorganic components in aerosol size-segregated at the puy de Dôme station (1,465 m a.s.l.), France, *Journal of Atmospheric Chemistry*, 69, doi:10.1007/s10874-012-9229-2, 2012b.
- 905 Brantner, B., Fierlinger, H., Puxbaum, H. and Berner, A.: Cloudwater chemistry in the subcooled droplet regime at Mount Sonnblick (3106 M A.S.L., Salzburg, Austria), *Water, Air, and Soil Pollution*, 74(3), 363–384, doi:10.1007/BF00479800, 1994.
- 910 Broquet, G., Chevallier, F., Bréon, F.-M., Kadygrov, N., Alemanno, M., Apadula, F., Hammer, S., Haszpra, L., Meinhardt, F., Morguí, J. A., Necki, J., Piacentino, S., Ramonet, M., Schmidt, M., Thompson, R. L., Vermeulen, A. T., Yver, C. and Ciais, P.: Regional inversion of CO₂ ecosystem fluxes from atmospheric measurements: reliability of the uncertainty estimates, *Atmospheric Chemistry and Physics*, 13(17), 9039–9056, doi:10.5194/acp-13-9039-2013, 2013.
- Chauvigné, A., Sellegri, K., Hervo, M., Montoux, N., Freville, P. and Goloub, P.: Comparison of the aerosol optical properties and size distribution retrieved by sun photometer with in situ measurements at midlatitude, *Atmospheric Measurement Techniques*, 9(9), 4569–4585, doi:10.5194/amt-9-4569-2016, 2016.
- 915 Colette, A., Aas, W., Banin, L., Braban, C. F., Ferm, M., Ortiz, A. G., Ilyn, I., Mar, K., Pandolfi, M., Putaud, J. P., Shatalov, V., Solberg, S., Spindler, G., Tarasova, O., Vana, M., Adani, M., Almodovar, P., Berton, E., Bessagnet, B., Bohlin-Nizzetto, P., Boruvkova, J., Breivik, K., Briganti, G., Cappelletti, A., Cuvelier, K., Derwent, R., D’Isidoro, M., Fagerli, H., Funk, C., Vivanco, M. G., Gonzalez Ortiz, A., Haeuber, R., Hueglin, C., Jenkins, S., Kerr, J., de Leeuw, F., Lynch, J., Manders, A., Mircea, M., Pay, M. T., Pritula, D., Querol, X., Raffort, V., Reiss, I., Roustan, Y., Sauvage, S., Scavo, K., Simpson, D., Smith, R., Tang, Y. S., Theobald, M., Torseth, K., tsyro, S., Pul, A., Vidic, S., Wallasch, M. and Wind, P.: Air pollution trends in the EMEP region between 1990 and 2012, Joint Report of the EMEP Task Force on Measurements and Modelling (TFMM), NILU., 2016.



- Dall'Osto, M., Beddows, D. C. S., Asmi, A., Poulain, L., Hao, L., Freney, E., Allan, J. D., Canagaratna, M., Crippa, M., Bianchi, F., de Leeuw, G., Eriksson, A., Swietlicki, E., Hansson, H. C., Henzing, J. S., Granier, C., Zemankova, K., Laj, P., Onasch, T., Prevot, A., Putaud, J. P., Sellegri, K., Vidal, M., Virtanen, A., Simo, R., Worsnop, D., O'Dowd, C., Kulmala, M. and Harrison, R. M.: Novel insights on new particle formation derived from a pan-european observing system, *Scientific Reports*, 8(1), 1482, doi:10.1038/s41598-017-17343-9, 2018.
- Deguillaume, L., Leriche, M., Desboeufs, K., Mailhot, G., George, C. and Chaumerliac, N.: Transition Metals in Atmospheric Liquid Phases: Sources, Reactivity, and Sensitive Parameters, *Chemical Reviews*, 105(9), 3388–3431, doi:10.1021/cr040649c, 2005.
- Deguillaume, L., Charbouillot, T., Joly, M., Vaïtilingom, M., Parazols, M., Marinoni, A., Amato, P., Delort, A.-M., Vinatier, V., Flossmann, A., Chaumerliac, N., Pichon, J. M., Houdier, S., Laj, P., Sellegri, K., Colomb, A., Brigante, M. and Mailhot, G.: Classification of clouds sampled at the puy de Dôme (France) based on 10 yr of monitoring of their physicochemical properties, *Atmospheric Chemistry and Physics*, 14(3), 1485–1506, doi:10.5194/acp-14-1485-2014, 2014.
- Dominutti, P., Keita, S., Bahino, J., Colomb, A., Liousse, C., Yoboué, V., Galy-Lacaux, C., Morris, E., Bouvier, L., Sauvage, S. and Borbon, A.: Anthropogenic VOCs in Abidjan, southern West Africa: from source quantification to atmospheric impacts, *Atmospheric Chemistry and Physics*, 19(18), 11721–11741, doi:10.5194/acp-19-11721-2019, 2019.
- Dubovik, O. and King, M. D.: A flexible inversion algorithm for retrieval of aerosol optical properties from Sun and sky radiance measurements, *Journal of Geophysical Research: Atmospheres*, 105(D16), 20673–20696, doi:10.1029/2000JD900282, 2000.
- Duplissy, J., Gysel, M., Sjogren, S., Meyer, N., Good, N., Kammermann, L., Michaud, V., Weigel, R., Martins dos Santos, S., Gruening, C., Villani, P., Laj, P., Sellegri, K., Metzger, A., McFiggans, G. B., Wehrle, G., Richter, R., Dommen, J., Ristovski, Z., Baltensperger, U. and Weingartner, E.: Intercomparison study of six HTDMAs: results and recommendations, *Atmospheric Measurement Techniques*, 2(2), 363–378, doi:10.5194/amt-2-363-2009, 2009.
- Farah, A., Freney, E., Chauvigné, A., Baray, J.-L., Rose, C., Picard, D., Colomb, A., Hadad, D., Abboud, M., Farah, W. and Sellegri, K.: Seasonal Variation of Aerosol Size Distribution Data at the Puy de Dôme Station with Emphasis on the Boundary Layer/Free Troposphere Segregation, *Atmosphere*, 9(7), doi:10.3390/atmos9070244, 2018.
- Freney, E., Sellegri, K., Canonaco, F., Boulon, J., Maxime, H., Weigel, R., M. Pichon, J., Colomb, A., Prevot, A. and Laj, P.: Seasonal variations in aerosol particle composition at the puy-de-Dôme research station in France, *Atmospheric Chemistry and Physics*, 11, 13047–13059, doi:10.5194/acp-11-13047-2011, 2011.
- Freney, E. and K., Sellegri and Eija, Asmi and Clemence, Rose and Aurelien, Chauvigne and Jean-Luc, Baray and Aurelie, Colomb and Maxime, Hervo and Nadege, Montoux and Laetitia, Bouvier and David, Picard: Experimental Evidence of the Feeding of the Free Troposphere with Aerosol Particles from the Mixing Layer, *Aerosol and Air Quality Research*, 16(3), 702–716, doi:10.4209/aaqr.2015.03.0164, 2016.
- Fréville, P., Montoux, N., Baray, J.-L., Chauvigné, A., Réveret, F., Hervo, M., Dionisi, D., Payen, G. and Sellegri, K.: LIDAR Developments at Clermont-Ferrand-France for Atmospheric Observation, *Sensors*, 15(2), 3041–3069, doi:10.3390/s150203041, 2015.
- Fröhlich, R., Cubison, M. J., Slowik, J. G., Bukowiecki, N., Prévôt, A. S. H., Baltensperger, U., Schneider, J., Kimmel, J. R., Gonin, M., Rohner, U., Worsnop, D. R. and Jayne, J. T.: The ToF-ACSM: a portable aerosol chemical speciation monitor with TOFMS detection, *Atmospheric Measurement Techniques*, 6(11), 3225–3241, doi:10.5194/amt-6-3225-2013, 2013.



- Gerber, H.: Liquid Water Content of Fogs and Hazes from Visible Light Scattering, *Journal of Climate and Applied Meteorology*, 23(8), 1247–1252, doi:10.1175/1520-0450(1984)023<1247:LWCOFA>2.0.CO;2, 1984.
- Gerber, H.: Direct measurement of suspended particulate volume concentration and far-infrared extinction coefficient with a laser-diffraction instrument, *Applied Optics*, 30(33), 4824–4831, doi:10.1364/AO.30.004824, 1991.
- 965 Gilge, S., Plass-Duelmer, C., Fricke, W., Kaiser, A., Ries, L., Buchmann, B. and Steinbacher, M.: Ozone, carbon monoxide and nitrogen oxides time series at four alpine GAW mountain stations in central Europe, *Atmospheric Chemistry and Physics*, 10(24), 12295–12316, doi:10.5194/acp-10-12295-2010, 2010.
- Guyot, G., Gourbeyre, C., Febvre, G., Shcherbakov, V., Burnet, F., Dupont, J.-C., Sellegri, K. and Jourdan, O.: Quantitative evaluation of seven optical sensors for cloud microphysical measurements at the Puy-de-Dôme Observatory, France, 970 *Atmospheric Measurement Techniques*, 8(10), 4347–4367, doi:10.5194/amt-8-4347-2015, 2015.
- Hadad, D., Baray, J.-L., Montoux, N., Van Baelen, J., Fréville, P., Pichon, J.-M., Bosser, P., Ramonet, M., Yver Kwok, C., Bègue, N. and Dufлот, V.: Surface and Tropospheric Water Vapor Variability and Decadal Trends at Two Supersites of CO-PDD (Cézeaux and Puy de Dôme) in Central France, *Atmosphere*, 9(8), doi:10.3390/atmos9080302, 2018.
- Hagen, M., van Baelen, J. and Richard, E.: Influence of the wind profile on the initiation of convection in mountainous 975 terrain, *Quarterly Journal of the Royal Meteorological Society*, 137(S1), 224–235, doi:10.1002/qj.784, 2011.
- Hervo, M., Sellegri, K., Pichon, J. M., Roger, J. C. and Laj, P.: Long term measurements of optical properties and their hygroscopic enhancement, *Atmospheric Chemistry and Physics Discussions*, 2014, 27731–27767, doi:10.5194/acpd-14-27731-2014, 2014.
- Hoerger, C. C., Claude, A., Plass-Duelmer, C., Reimann, S., Eckart, E., Steinbrecher, R., Aalto, J., Arduini, J., Bonnaire, N., 980 Cape, J. N., Colomb, A., Connolly, R., Diskova, J., Dumitrean, P., Ehlers, C., Gros, V., Hakola, H., Hill, M., Hopkins, J. R., Jäger, J., Junek, R., Kajos, M. K., Klemp, D., Leuchner, M., Lewis, A. C., Locoge, N., Maione, M., Martin, D., Michl, K., Nemitz, E., O'Doherty, S., Pérez Ballesta, P., Ruuskanen, T. M., Sauvage, S., Schmidbauer, N., Spain, T. G., Straube, E., Vana, M., Vollmer, M. K., Wegener, R. and Wenger, A.: ACTRIS non-methane hydrocarbon intercomparison experiment in Europe to support WMO GAW and EMEP observation networks, *Atmospheric Measurement Techniques*, 8(7), 2715–2736, 985 doi:10.5194/amt-8-2715-2015, 2015.
- Holben, B. N., Eck, T. F., Slutsker, I., Tanré, D., Buis, J. P., Setzer, A., Vermote, E., Reagan, J. A., Kaufman, Y. J., Nakajima, T., Lavenue, F., Jankowiak, I. and Smirnov, A.: AERONET-A Federated Instrument Network and Data Archive for Aerosol Characterization, *Remote Sensing of Environment*, 66(1), 1–16, doi:10.1016/S0034-4257(98)00031-5, 1998.
- Holmgren, H., Sellegri, K., Hervo, M., Rose, C., Freney, E., Villani, P. and Laj, P.: Hygroscopic properties and mixing state 990 of aerosol measured at the high-altitude site Puy de Dôme (1465 m a.s.l.), France, *Atmospheric Chemistry and Physics*, 14(18), 9537–9554, doi:10.5194/acp-14-9537-2014, 2014.
- IPCC: Climate Change 2013: The Physical Science Basis. Contribution of Working Group I to the Fifth Assessment Report of the Intergovernmental Panel on Climate Change, Cambridge University Press, Cambridge, United Kingdom and New York, NY, USA., 2013.
- 995 Joly, M., Attard, E., Sancelme, M., Deguillaume, L., Guilbaud, C., Morris, C. E., Amato, P. and Delort, A.-M.: Ice nucleation activity of bacteria isolated from cloud water, *Atmospheric Environment*, 70, 392–400, doi:10.1016/j.atmosenv.2013.01.027, 2013.



- 1000 Joly, M., Amato, P., Deguillaume, L., Monier, M., Hoose, C. and Delort, A.-M.: Quantification of ice nuclei active at near 0 °C temperatures in low-altitude clouds at the Puy de Dôme atmospheric station, *Atmospheric Chemistry and Physics*, 14(15), 8185–8195, doi:10.5194/acp-14-8185-2014, 2014.
- Joly, M., Amato, P., Sancelme, M., Vinatier, V., Abrantes, M., Deguillaume, L. and Delort, A.-M.: Survival of microbial isolates from clouds toward simulated atmospheric stress factors, *Atmospheric Environment*, 117, 92–98, doi:10.1016/j.atmosenv.2015.07.009, 2015.
- 1005 Jonson, J. E., Simpson, D., Fagerli, H. and Solberg, S.: Can we explain the trends in European ozone levels?, *Atmospheric Chemistry and Physics*, 6(1), 51–66, doi:10.5194/acp-6-51-2006, 2006.
- Kangasluoma, J., Junninen, H., Lehtipalo, K., Mikkilä, J., Vanhanen, J., Attoui, M., Sipilä, M., Worsnop, D., Kulmala, M. and Petäjä, T.: Remarks on ion generation for CPC detection efficiency studies in sub-3-nm size range, *Aerosol Science and Technology*, 47(5), 556–563, doi:10.1080/02786826.2013.773393, 2013.
- 1010 Kontkanen, J., Lehtipalo, K., Ahonen, L., Kangasluoma, J., Manninen, H. E., Hakala, J., Rose, C., Sellegri, K., Xiao, S., Wang, L., Qi, X., Nie, W., Ding, A., Yu, H., Lee, S., Kerminen, V.-M., Petäjä, T. and Kulmala, M.: Measurements of sub-3 nm particles using a particle size magnifier in different environments: from clean mountain top to polluted megacities, *Atmospheric Chemistry and Physics*, 17(3), 2163–2187, doi:10.5194/acp-17-2163-2017, 2017.
- 1015 Labbouz, L., Van Baelen, J., Tridon, F., Reverdy, M., Hagen, M., Bender, M., Dick, G., Schellander-Gorgas, T. and Planche, C.: Precipitation on the lee side of the Vosges Mountains: Multi-instrumental study of one case from the COPS campaign, *Meteorologische Zeitschrift*, 22, 413–432, doi:10.1127/0941-2948/2013/0413, 2013.
- Labbouz, L., Van Baelen, J. and Duroure, C.: Investigation of the links between water vapor field evolution and rain rate based on 5 years of measurements at a midlatitude site, *Geophysical Research Letters*, 42(21), 9538–9545, doi:10.1002/2015GL066048, 2015.
- 1020 Laj, P., Flossmann, A. I., Wobrock, W., Fuzzi, S., Orsi, G., Ricci, L., Mertes, S., Schwarzenböck, A., Heintzenberg, J. and Ten Brink, H.: Behaviour of H₂O₂, NH₃, and black carbon in mixed-phase clouds during CIME, *Atmospheric Research*, 58(4), 315–336, doi:10.1016/S0169-8095(01)00097-7, 2001.
- Lallement, A., Vinatier, V., Brigante, M., Deguillaume, L., Delort, A. M. and Mailhot, G.: First evaluation of the effect of microorganisms on steady state hydroxyl radical concentrations in atmospheric waters, *Chemosphere*, 212, 715–722, doi:10.1016/j.chemosphere.2018.08.128, 2018a.
- 1025 Lallement, A., Besaury, L., Tixier, E., Sancelme, M., Amato, P., Vinatier, V., Canet, I., Polyakova, O. V., Artaev, V. B., Lebedev, A. T., Deguillaume, L., Mailhot, G. and Delort, A.-M.: Potential for phenol biodegradation in cloud waters, *Biogeosciences*, 15(18), 5733–5744, doi:10.5194/bg-15-5733-2018, 2018b.
- 1030 Lebedev, A. T., Polyakova, O. V., Mazur, D. M., Artaev, V. B., Canet, I., Lallement, A., Väitilingom, M., Deguillaume, L. and Delort, A.-M.: Detection of semi-volatile compounds in cloud waters by GC×GC-TOF-MS. Evidence of phenols and phthalates as priority pollutants, *Environmental Pollution*, 241, 616–625, doi:10.1016/j.envpol.2018.05.089, 2018.
- Li, Q., Sritharathikhun, P. and Motomizu, S.: Development of Novel Reagent for Hantzsch Reaction for the Determination of Formaldehyde by Spectrophotometry and Fluorometry, *Analytical sciences : the international journal of the Japan Society for Analytical Chemistry*, 23, 413–7, doi:10.2116/analsci.23.413, 2007.



- 1035 Lopez, M., Schmidt, M., Ramonet, M., Bonne, J.-L., Colomb, A., Kazan, V., Laj, P. and Pichon, J.-M.: Three years of semicontinuous greenhouse gas measurements at the Puy de Dôme station (central France), *Atmospheric Measurement Techniques*, 8(9), 3941–3958, doi:10.5194/amt-8-3941-2015, 2015.
- Lothon, M., Barnéoud, P., Gabella, O., Lohou, F., Derrien, S., Rondi, S., Chiriaco, M., Bastin, S., Dupont, J.-C., Haeffelin, M., Badosa, J., Pascal, N. and Montoux, N.: ELIFAN, an algorithm for the estimation of cloud cover from sky imagers, *Atmospheric Measurement Techniques Discussions*, 2019, 1–27, doi:10.5194/amt-2018-452, 2019.
- 1040 Manninen, H. E., Nieminen, T., Asmi, E., Gagné, S., Häkkinen, S., Lehtipalo, K., Aalto, P., Vana, M., Mirme, A., Mirme, S., Hörrak, U., Plass-Dülmer, C., Stange, G., Kiss, G., Hoffer, A., Törő, N., Moerman, M., Henzing, B., de Leeuw, G., Brinkenberg, M., Kouvarakis, G. N., Bougiatioti, A., Mihalopoulos, N., O'Dowd, C., Ceburnis, D., Arneth, A., Svenningsson, B., Swietlicki, E., Tarozzi, L., Decesari, S., Facchini, M. C., Birmili, W., Sonntag, A., Wiedensohler, A., Boulon, J., Sellegri, K., Laj, P., Gysel, M., Bukowiecki, N., Weingartner, E., Wehrle, G., Laaksonen, A., Hamed, A.,
- 1045 Joutsensaari, J., Petäjä, T., Kerminen, V.-M. and Kulmala, M.: EUCAARI ion spectrometer measurements at 12 European sites – analysis of new particle formation events, *Atmospheric Chemistry and Physics*, 10(16), 7907–7927, doi:10.5194/acp-10-7907-2010, 2010.
- Manninen, H. E., Mirme, S., Mirme, A., Petäjä, T. and Kulmala, M.: How to reliably detect molecular clusters and nucleation mode particles with Neutral cluster and Air Ion Spectrometer (NAIS), *Atmospheric Measurement Techniques*, 9(8), 3577–3605, doi:10.5194/amt-9-3577-2016, 2016.
- 1050 Marinoni, A., Laj, P., Sellegri, K. and Mailhot, G.: Cloud chemistry at the Puy de Dôme: variability and relationships with environmental factors, *Atmospheric Chemistry and Physics*, 4(3), 715–728, doi:10.5194/acp-4-715-2004, 2004.
- Marinoni, A., Parazols, M., Brigante, M., Deguillaume, L., Amato, P., Delort, A.-M., Laj, P. and Mailhot, G.: Hydrogen peroxide in natural cloud water: Sources and photoreactivity, *Atmospheric Research*, 101(1), 256–263, doi:10.1016/j.atmosres.2011.02.013, 2011.
- 1055 Masson, O., de Vismes Ott, A., Bourcier, L., Paulat, P., Ribeiro, M., Pichon, J.-M., Sellegri, K. and Gurriaran, R.: Change of radioactive cesium (^{137}Cs and ^{134}Cs) content in cloud water at an elevated site in France, before and after the Fukushima nuclear accident: Comparison with radioactivity in rainwater and in aerosol particles, *Atmospheric Research*, 151, 45–51, doi:10.1016/j.atmosres.2014.03.031, 2015.
- 1060 Masson, O., Bieringer, J., Brattich, E., Dalheimer, A., Estier, S., Penev, I., Ringer, W., Schlosser, C., Steinkopff, T., Steinmann, P., Tositti, L., Van Beek, P. and Vismes-Ott, A. de: Variation in airborne ^{134}Cs , ^{137}Cs , particulate ^{131}I and ^7Be maximum activities at high-altitude European locations after the arrival of Fukushima-labeled air masses, *Journal of Environmental Radioactivity*, 162–163, 14–22, doi:10.1016/j.jenvrad.2016.05.004, 2016.
- 1065 Mirme, A., Tamm, E., Mordas, G., Vana, M., Uin, J., Mirme, S., Bernotas, T., Laakso, L., Hirsikko, A. and Kulmala, M.: A wide-range multi-channel Air Ion Spectrometer, *Boreal Environment Research*, 12, 247–264, 2007.
- Mirme, S. and Mirme, A.: The mathematical principles and design of the NAIS – a spectrometer for the measurement of cluster ion and nanometer aerosol size distributions, *Atmospheric Measurement Techniques*, 6(4), 1061–1071, doi:10.5194/amt-6-1061-2013, 2013.
- 1070 Mouchel-Vallon, C., Deguillaume, L., Monod, A., Perroux, H., Rose, C., Ghigo, G., Long, Y., Leriche, M., Aumont, B., Patryl, L., Armand, P. and Chaumerliac, N.: CLEPS 1.0: A new protocol for cloud aqueous phase oxidation of VOC mechanisms, *Geoscientific Model Development*, 10(3), 1339–1362, doi:10.5194/gmd-10-1339-2017, 2017.



- 1075 Ng, N. L., Herndon, S. C., Trimborn, A., Canagaratna, M. R., Croteau, P. L., Onasch, T. B., Sueper, D., Worsnop, D. R., Zhang, Q., Sun, Y. L. and Jayne, J. T.: An aerosol chemical speciation monitor (ACSM) for routine monitoring of the composition and mass concentrations of ambient aerosol, *Aerosol Science and Technology*, 45(7), 780–794, doi:10.1080/02786826.2011.560211, 2011.
- 1080 Pandolfi, M., Alados-Arboledas, L., Alastuey, A., Andrade, M., Angelov, C., Artiñano, B., Backman, J., Baltensperger, U., Bonasoni, P., Bukowiecki, N., Collaud Coen, M., Conil, S., Coz, E., Crenn, V., Dudoitis, V., Ealo, M., Eleftheriadis, K., Favez, O., Fetfatzis, P., Fiebig, M., Flentje, H., Ginot, P., Gysel, M., Henzing, B., Hoffer, A., Holubova Smejkalova, A., Kalapov, I., Kalivitis, N., Kouvarakis, G., Kristensson, A., Kulmala, M., Lihavainen, H., Lunder, C., Luoma, K., Lyamani, H., Marinoni, A., Mihalopoulos, N., Moerman, M., Nicolas, J., O'Dowd, C., Petäjä, T., Petit, J.-E., Pichon, J. M., Prokopiuk, N., Putaud, J.-P., Rodríguez, S., Sciare, J., Sellegri, K., Swietlicki, E., Titos, G., Tuch, T., Tunved, P., Ulevicius, V., Vaishya, A., Vana, M., Virkkula, A., Vratolis, S., Weingartner, E., Wiedensohler, A. and Laj, P.: A European aerosol phenomenology – 6: scattering properties of atmospheric aerosol particles from 28 ACTRIS sites, *Atmospheric Chemistry and Physics*, 18(11), 7877–7911, doi:10.5194/acp-18-7877-2018, 2018.
- 1085 Passananti, M., Vinatier, V., Delort, A.-M., Mailhot, G. and Brigante, M.: Siderophores in Cloud Waters and Potential Impact on Atmospheric Chemistry: Photoreactivity of Iron Complexes under Sun-Simulated Conditions, *Environmental Science & Technology*, 50(17), 9324–9332, doi:10.1021/acs.est.6b02338, 2016.
- 1090 Petzold, A. and Schönlinner, M.: Multi-angle absorption photometry—a new method for the measurement of aerosol light absorption and atmospheric black carbon, *Journal of Aerosol Science*, 35(4), 421–441, doi:10.1016/j.jaerosci.2003.09.005, 2004.
- Planche, C., Wobrock, W., Flossmann, A., Tridon, F., Labbouz, L. and Van Baelen, J.: Small scale topography influence on the formation of three convective systems observed during COPS over the Vosges Mountains, *Meteorologische Zeitschrift*, 22(4), 395–411, doi:10.1127/0941-2948/2013/0402, 2013.
- 1095 Pouzet, G., Peghaire, E., Aguès, M., Baray, J.-L., Conen, F. and Amato, P.: Atmospheric Processing and Variability of Biological Ice Nucleating Particles in Precipitation at Opme, France, *Atmosphere*, 8(11), doi:10.3390/atmos8110229, 2017.
- Ramonet, M., Ciais, P., Aalto, T., Aulagnier, C., Chevallier, F., Cipriano, D., Conway, T., Haszpra, L., Kazan, V., Meinhardt, F., Paris, J.-D., Schmid, M., Simmonds, P., Xueref-Rémy, Ir. and Necki, J.: A recent build-up of atmospheric CO₂ over Europe. Part 1: observed signals and possible explanations, *Tellus B: Chemical and Physical Meteorology*, 62(1), 1–13, doi:10.1111/j.1600-0889.2009.00442.x, 2010.
- 1100 Renard, P., Canet, I., Sancelme, M., Wirgot, N., Deguillaume, L. and Delort, A.-M.: Screening of cloud microorganisms isolated at the Puy de Dôme (France) station for the production of biosurfactants, *Atmospheric Chemistry and Physics*, 16(18), 12347–12358, doi:10.5194/acp-16-12347-2016, 2016.
- Roberts, G. C. and Nenes, A.: A continuous-flow streamwise thermal-gradient CCN chamber for atmospheric measurements, *Aerosol Science and Technology*, 39(3), 206–221, doi:10.1080/027868290913988, 2005.
- 1105 Rose, C., Boulon, J., Hervo, M., Holmgren, H., Asmi, E., Ramonet, M., Laj, P. and Sellegri, K.: Long-term observations of cluster ion concentration, sources and sinks in clear sky conditions at the high-altitude site of the Puy de Dôme, France, *Atmospheric Chemistry and Physics*, 13(22), 11573–11594, doi:10.5194/acp-13-11573-2013, 2013.
- 1110 Rose, C., Sellegri, K., Asmi, E., Hervo, M., Freney, E., Colomb, A., Junninen, H., Duplissy, J., Sipilä, M., Kontkanen, J., Lehtipalo, K. and Kulmala, M.: Major contribution of neutral clusters to new particle formation at the interface between the boundary layer and the free troposphere, *Atmospheric Chemistry and Physics*, 15(6), 3413–3428, doi:10.5194/acp-15-3413-2015, 2015.



- Rose, C., Chaumerliac, N., Deguillaume, L., Perroux, H., Mouchel-Vallon, C., Leriche, M., Patryl, L. and Armand, P.: Modeling the partitioning of organic chemical species in cloud phases with CLEPS (1.1), *Atmospheric Chemistry and Physics*, 18(3), 2225–2242, doi:10.5194/acp-18-2225-2018, 2018.
- 1115 Seck, I. and Van Baelen, J.: Geostatistical Merging of a Single-Polarized X-Band Weather Radar and a Sparse Rain Gauge Network over an Urban Catchment, *Atmosphere*, 9(12), doi:10.3390/atmos9120496, 2018.
- Sellegrì, K., Laj, P., Marinoni, A., Dupuy, R., Legrand, M. and Preunkert, S.: Contribution of gaseous and particulate species to droplet solute composition at the Puy de Dôme, France, *Atmospheric Chemistry and Physics*, 3(5), 1509–1522, doi:10.5194/acp-3-1509-2003, 2003a.
- 1120 Sellegrì, K., Laj, P., Dupuy, R., Legrand, M., Preunkert, S. and Putaud, J.-P.: Size-dependent scavenging efficiencies of multicomponent atmospheric aerosols in clouds, *Journal of Geophysical Research: Atmospheres*, 108(D11), doi:10.1029/2002JD002749, 2003b.
- Sellegrì, K., Rose, C., Marinoni, A., Lupi, A., Wiedensohler, A., Andrade, M., Bonasoni, P. and Laj, P.: New Particle Formation: A Review of Ground-Based Observations at Mountain Research Stations, *Atmosphere*, 10(9), doi:10.3390/atmos10090493, 2019.
- 1125 Sjögren, S., Gysel, M., Weingartner, E., Alfarra, M. R., Duplissy, J., Cozic, J., Crosier, J., Coe, H. and Baltensperger, U.: Hygroscopicity of the submicrometer aerosol at the high-alpine site Jungfraujoch, 3580 m a.s.l., Switzerland, *Atmospheric Chemistry and Physics*, 8(18), 5715–5729, doi:10.5194/acp-8-5715-2008, 2008.
- Stookey, L. L.: Ferrozine-a new spectrophotometric reagent for iron, *Analytical Chemistry*, 42(7), 779–781, doi:10.1021/ac60289a016, 1970.
- 1130 Sturm, P., Leuenberger, M. and Schmidt, M.: Atmospheric O₂, CO₂ and δ¹³C observations from the remote sites Jungfraujoch, Switzerland, and Puy de Dôme, France, *Geophysical Research Letters*, 32(17), doi:10.1029/2005GL023304, 2005.
- Svenningsson, B., Hansson, H.-C., Wiedensohler, A., Noone, K., Ogren, J., Hallberg, A. and Colville, R.: Hygroscopic growth of aerosol particles and its influence on nucleation scavenging in cloud: Experimental results from Kleiner Feldberg, *Journal of Atmospheric Chemistry*, 19(1), 129–152, doi:10.1007/BF00696586, 1994.
- 1135 Svenningsson, B., Hansson, H.-C., Martinsson, B., Wiedensohler, A., Swietlicki, E., Cederfelt, S.-I., Wendisch, M., Bower, K. N., Choularton, T. W. and Colville, R. N.: Cloud droplet nucleation scavenging in relation to the size and hygroscopic behaviour of aerosol particles, *Atmospheric Environment*, 31(16), 2463–2475, doi:10.1016/S1352-2310(96)00179-3, 1997.
- Tridon, F., Van Baelen, J. and Pointin, Y.: Aliasing in Micro Rain Radar data due to strong vertical winds, *Geophysical Research Letters*, 38(2), doi:10.1029/2010GL046018, 2011.
- 1140 Vaïtilingom, M., Charbouillot, T., Deguillaume, L., Maisonnobe, R., Parazols, M., Amato, P., Sancelme, M. and Delort, A.-M.: Atmospheric chemistry of carboxylic acids: microbial implication versus photochemistry, *Atmospheric Chemistry and Physics*, 11(16), 8721–8733, doi:10.5194/acp-11-8721-2011, 2011.
- 1145 Vaïtilingom, M., Attard, E., Gaiani, N., Sancelme, M., Deguillaume, L., Flossmann, A. I., Amato, P. and Delort, A.-M.: Long-term features of cloud microbiology at the puy de Dôme (France), *Atmospheric Environment*, 56, 88–100, doi:10.1016/j.atmosenv.2012.03.072, 2012.



- Väitilingom, M., Deguillaume, L., Vinatier, V., Sancelme, M., Amato, P., Chaumerliac, N. and Delort, A.-M.: Potential impact of microbial activity on the oxidant capacity and organic carbon budget in clouds, *Proceedings of the National Academy of Sciences*, 110(2), 559, doi:10.1073/pnas.1205743110, 2013.
- Valentino, F. L., Leuenberger, M., Uglietti, C. and Sturm, P.: Measurements and trend analysis of O₂, CO₂ and δ¹³C of CO₂ from the high altitude research station Jungfraujoch, Switzerland — A comparison with the observations from the remote site Puy de Dôme, France, *Science of the Total Environment*, 391(2), 203–210, doi:10.1016/j.scitotenv.2007.10.009, 2008.
- Van Baelen, J. and Penide, G.: Study of water vapor vertical variability and possible cloud formation with a small network of GPS stations, *Geophysical Research Letters*, 36(2), doi:10.1029/2008GL036148, 2009.
- Van Baelen, J., Reverdy, M., Tridon, F., Labbouz, L., Dick, G., Bender, M. and Hagen, M.: On the relationship between water vapour field evolution and the life cycle of precipitation systems, *Quarterly Journal of the Royal Meteorological Society*, 137(S1), 204–223, doi:10.1002/qj.785, 2011.
- Vanhanen, J., Mikkilä, J., Lehtipalo, K., Sipilä, M., Manninen, H. E., Siivola, E., Petäjä, T. and Kulmala, M.: Particle size magnifier for nano-CN detection, *Aerosol Science and Technology*, 45(4), 533–542, doi:10.1080/02786826.2010.547889, 2011.
- Venzac, H., Sellegri, K. and Laj, P.: Nucleation events detected at the high altitude site of the Puy de Dôme Research Station, France, *Boreal Environment Research*, 12, 2007.
- Venzac, H., Sellegri, K., Villani, P., Picard, D. and Laj, P.: Seasonal variation of aerosol size distributions in the free troposphere and residual layer at the puy de Dôme station, France, *Atmospheric Chemistry and Physics*, 9(4), 1465–1478, doi:10.5194/acp-9-1465-2009, 2009.
- Villani, P., Picard, D., Michaud, V., Laj, P. and Wiedensohler, A.: Design and validation of a Volatility Hygroscopic Tandem Differential Mobility Analyzer (VH-TDMA) to characterize the relationships between the thermal and hygroscopic properties of atmospheric aerosol particles, *Aerosol Science and Technology*, 42(9), 729–741, doi:10.1080/02786820802255668, 2008.
- Vinatier, V., Wirgot, N., Joly, M., Sancelme, M., Abrantes, M., Deguillaume, L. and Delort, A.-M.: Siderophores in Cloud Waters and Potential Impact on Atmospheric Chemistry: Production by Microorganisms Isolated at the Puy de Dôme Station, *Environmental Science & Technology*, 50(17), 9315–9323, doi:10.1021/acs.est.6b02335, 2016.
- Voisin, D., Legrand, M. and Chaumerliac, N.: Scavenging of acidic gases (HCOOH, CH₃COOH, HNO₃, HCl, and SO₂) and ammonia in mixed liquid-solid water clouds at the Puy de Dôme mountain (France), *Journal of Geophysical Research: Atmospheres*, 105(D5), 6817–6835, doi:10.1029/1999JD900983, 2000.
- Wang, M., Perroux, H., Fleuret, J., Bianco, A., Colomb, A., Borbon, A. and Deguillaume, L.: Anthropogenic and biogenic hydrophobic VOCs detected in clouds at the puy de Dôme station using Stir Bar Sorptive Extraction: Deviation from the Henry's law prediction, *Atmospheric Research*, in revision, 2019.
- Wiedensohler, A., Birmili, W., Nowak, A., Sonntag, A., Weinhold, K., Merkel, M., Wehner, B., Tuch, T., Pfeifer, S., Fiebig, M., Fjåraa, A. M., Asmi, E., Sellegri, K., Depuy, R., Venzac, H., Villani, P., Laj, P., Aalto, P., Ogren, J. A., Swietlicki, E., Williams, P., Roldin, P., Quincey, P., Hüglin, C., Fierz-Schmidhauser, R., Gysel, M., Weingartner, E., Riccobono, F., Santos, S., Gruning, C., Faloon, K., Beddows, D., Harrison, R., Monahan, C., Jennings, S. G., O'Dowd, C. D., Marinoni, A., Horn, H.-G., Keck, L., Jiang, J., Scheckman, J., McMurry, P. H., Deng, Z., Zhao, C. S., Moerman, M., Henzing, B., de Leeuw, G., Löschau, G. and Bastian, S.: Mobility particle size spectrometers: harmonization of technical standards and data



structure to facilitate high quality long-term observations of atmospheric particle number size distributions, *Atmospheric Measurement Techniques*, 5(3), 657–685, doi:10.5194/amt-5-657-2012, 2012.

Wirgot, N., Vinatier, V., Deguillaume, L., Sancelme, M. and Delort, A.-M.: H₂O₂ modulates the energetic metabolism of the cloud microbiome, *Atmospheric Chemistry and Physics*, 17(24), 14841–14851, doi:10.5194/acp-17-14841-2017, 2017.

- 1190 Wulfmeyer, V., Behrendt, A., Kottmeier, C., Corsmeier, U., Barthlott, C., Craig, G. C., Hagen, M., Althausen, D., Aoshima, F., Arpagaus, M., Bauer, H.-S., Bennett, L., Blyth, A., Brandau, C., Champollion, C., Crewell, S., Dick, G., Di Girolamo, P., Dorninger, M., Dufournet, Y., Eigenmann, R., Engelmann, R., Flamant, C., Foken, T., Gorgas, T., Grzeschik, M., Handwerker, J., Hauck, C., Höller, H., Junkermann, W., Kalthoff, N., Kiemle, C., Klink, S., König, M., Krauss, L., Long, C. N., Madonna, F., Mobbs, S., Neininger, B., Pal, S., Peters, G., Pigeon, G., Richard, E., Rotach, M. W., Russchenberg, H., Schwitalla, T., Smith, V., Steinacker, R., Trentmann, J., Turner, D. D., van Baelen, J., Vogt, S., Volkert, H., Weckwerth, T., Wernli, H., Wieser, A. and Wirth, M.: The Convective and Orographically-induced Precipitation Study (COPS): the scientific strategy, the field phase, and research highlights, *Quarterly Journal of the Royal Meteorological Society*, 137(S1), 3–30, doi:10.1002/qj.752, 2011.
- 1195
- 1200 Zwiebel, J., Van Baelen, J., Anquetin, S., Pointin, Y. and Boudevillain, B.: Impacts of orography and rain intensity on rainfall structure. The case of the HyMeX IOP7a event, *Quarterly Journal of the Royal Meteorological Society*, 142(S1), 310–319, doi:10.1002/qj.2679, 2016.



Table 1: List of instruments deployed at PUY.

Instrument	Parameter	Begin of operation	Network, Research infrastructure, national and local services...	Laboratory involved
Sonic Anemometer	Wind speed and direction	1995		
Meteorological station	Pressure, temperature, humidity	1995		
ACSM (Aerodyne)	Aerosol chemical composition	2015	CLAP, ACTRIS, GAW	
MAAP	Black carbon	2000	CLAP, ACTRIS, GAW	
CPC (TSI)	Total aerosol number	2000	CLAP, ACTRIS, GAW	
SMPS, OPC Grimm	Aerosol size distribution	2001	CLAP, ACTRIS, GAW	
Photometer	Aerosol optical depth	2005	CLAP, ACTRIS, GAW	
TEOM	Aerosol mass	2005	CLAP, ACTRIS, GAW	
NAIS	Ions cluster size distribution	2006	CLAP, ACTRIS, GAW	
HTDMA (homemade)	Aerosol hygroscopicity	2009	ACTRIS	
Scanotron (homemade)	CCN	2012	ACTRIS	
Nephelometer (TSI)	Diffusion coefficient	2003	CLAP, ACTRIS, GAW	
Filter	Radionuclide aerosols	2005	OPERA	IRSN
Alpha spectrometer	Radon-222	2002	RAMCES	LSCE, Paris
Fluorescence UV (TEI 43 CTL)	SO ₂	1995	PUY-GAZ, EMEP	
UV absorption (TEI 49 i)	O ₃	1995	PUY-GAZ, EMEP, GAW	
Infra-Red absorption (TEI)	CO	2002-2012	PUY-GAZ, EMEP, ICOS	
O ₃ chemiluminescence (TEI 42 CTL)	NO _x	2003	PUY-GAZ, EMEP, ACTRIS, GAW	
GC-MS (Perkin Elmer)	VOC (NMHCs, BVOC)	2010	PUY-GAZ, ACTRIS, GAW	



NDIR (Licor)	CO ₂	2000-2012	RAMCES	LSCE, Paris
CRDS (Picarro)	CO ₂ , CH ₄ , CO	2012-2015	RAMCES, ICOS	LSCE, Paris
GC-FID/ECD (Agilent)	CO ₂ , CH ₄ , N ₂ O, SF ₆	2010-2015	RAMCES, ICOS	LSCE, Paris
Cloud Impactor (Homemade)	Cloud microorganisms	2003	PUY-CLOUD	ICCF
Hi-volume impingers (Kärcher DS6)	Microorganisms and biological particles in clouds and aerosols	2014	PUY-CLOUD	ICCF
Impactor	Radionuclide cloud	2007	OPERA	IRSN
GPS	Integrated Water Vapor	2011	RENAG	



Table 2: List of instruments deployed at Opme.

Instrument	Parameter	Begin of operation	Network, Research infrastructure, national and local services...	Laboratory involved
Meteorological station	Pressure, Temperature, Humidity	2017		
Rain gauge	Precipitation	1998		
Disdrometer	Precipitations	2006		
VHF profiler	Wind profiles	1998	E-Profile	
	Radionuclide aerosols	2004	OPERA	IRSN
	Radionuclide rain	2004	OPERA	IRSN
MRR	Rain reflectivity profiles	2006		
Precipitation collector	Biological ice nucleating particles, chemical composition	2015		ICCF
GPS	Integrated Water Vapor	2011	RENAG	



Table 3: List of instruments deployed at Cézeaux and Aulnat.

Instrument	Parameter	Begin of operation	Network, Research infrastructure, national and local services...	Laboratory involved
Meteorological station	Pressure, Temperature, Humidity	2002		
Rain gauge	Precipitations	1994		
MRR	Rain reflectivity profiles	2014		
Band X RADAR	Rain reflectivity	2006		
GPS	Integrated Water Vapor	2007	RENAG	ENSTA Bretagne
Disdrometer	Precipitations	2007		
LIDAR	Aerosol/H ₂ O profiles, cirrus	2008	EARLINET, ACTRIS	
UHF profiler	Wind profiles	2014	E-Profile	LA Toulouse
Full sky imager	Cloud fraction	2015		

1210

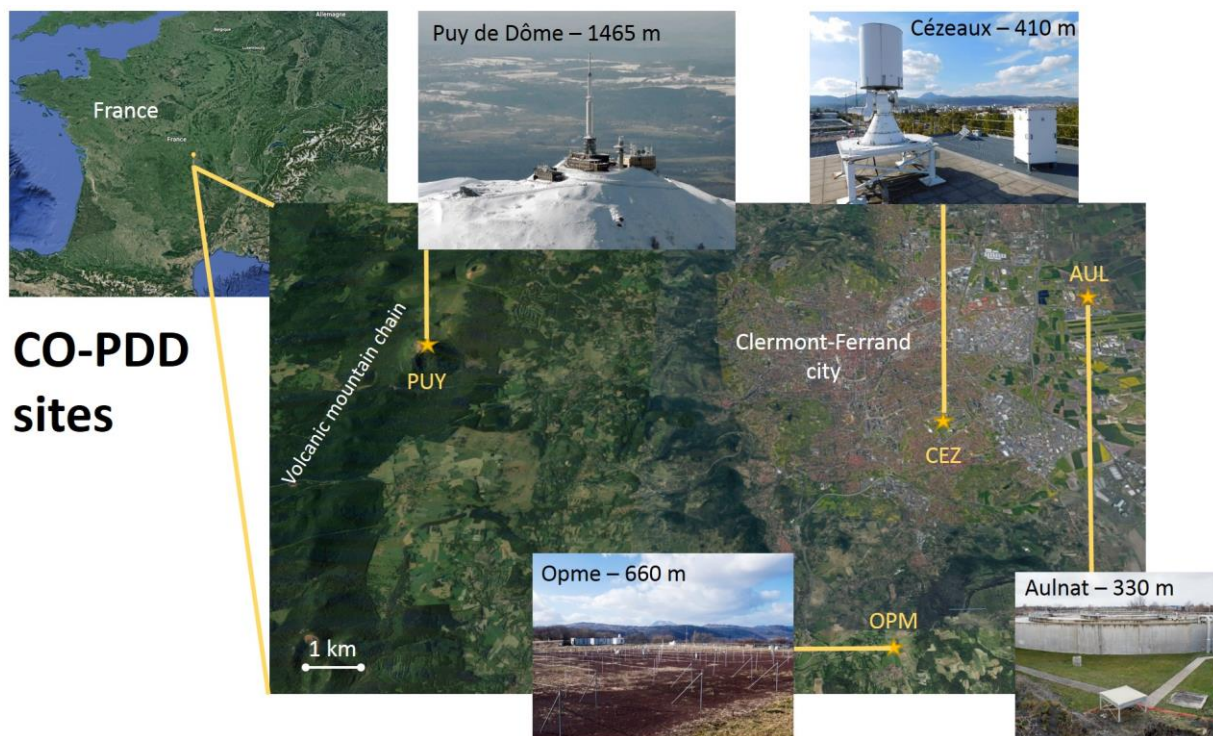


Figure 1: Overview maps showing the location and photos of the CO-PDD sites. This figure was created using ©Google Map.




Figure 2: Historical views of the observatory. (a) Living chalet-style house in front of the observation tower at the top of the puy de Dôme volcano, (b) lowland station in the center of Clermont-Ferrand, rue Rabanesse.

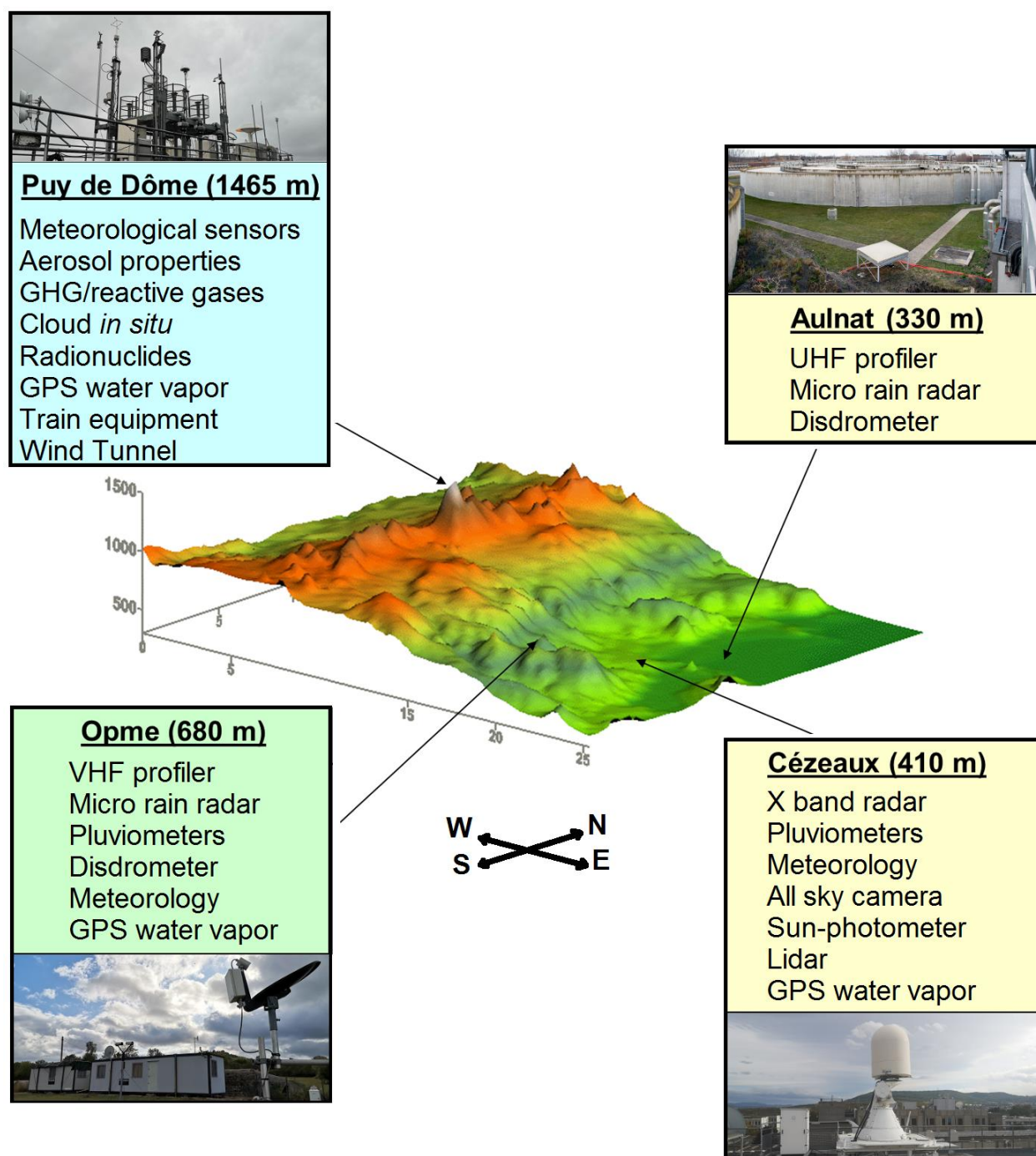
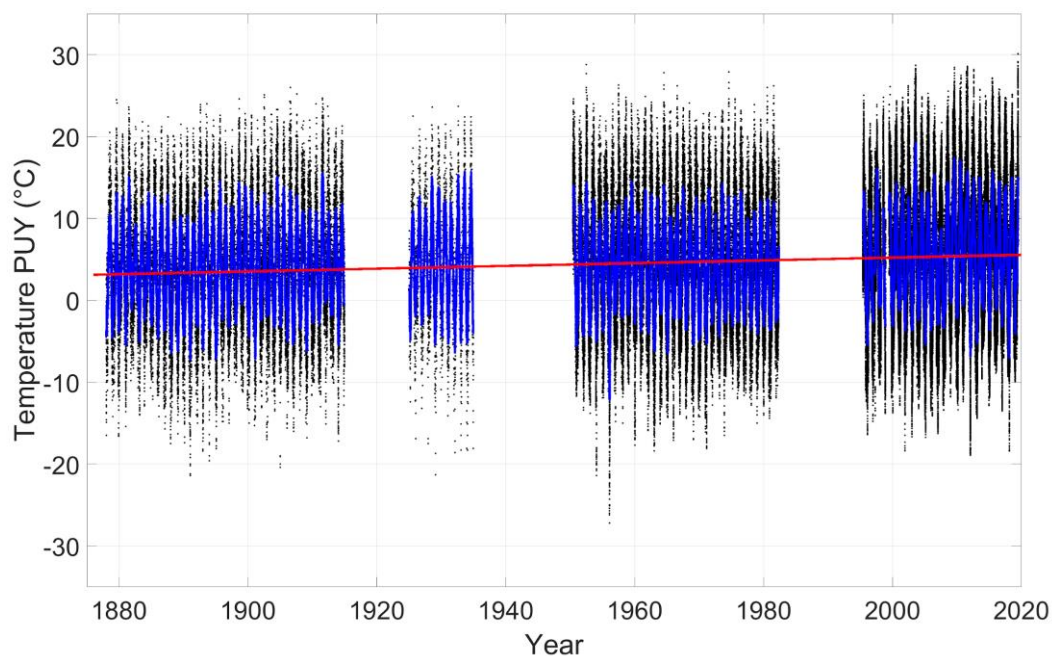


Figure 3: Instruments and measurement sites of the CO-PDD atmospheric research station.



Figure 3: CO-PDD parameters or instruments and relative sites.



1225

Figure 4: Long series of temperature at PUY station. The hourly means are in black, the monthly means are in blue and the linear regression line is in red (slope: $+1.4 \pm 0.7$ °C per century).

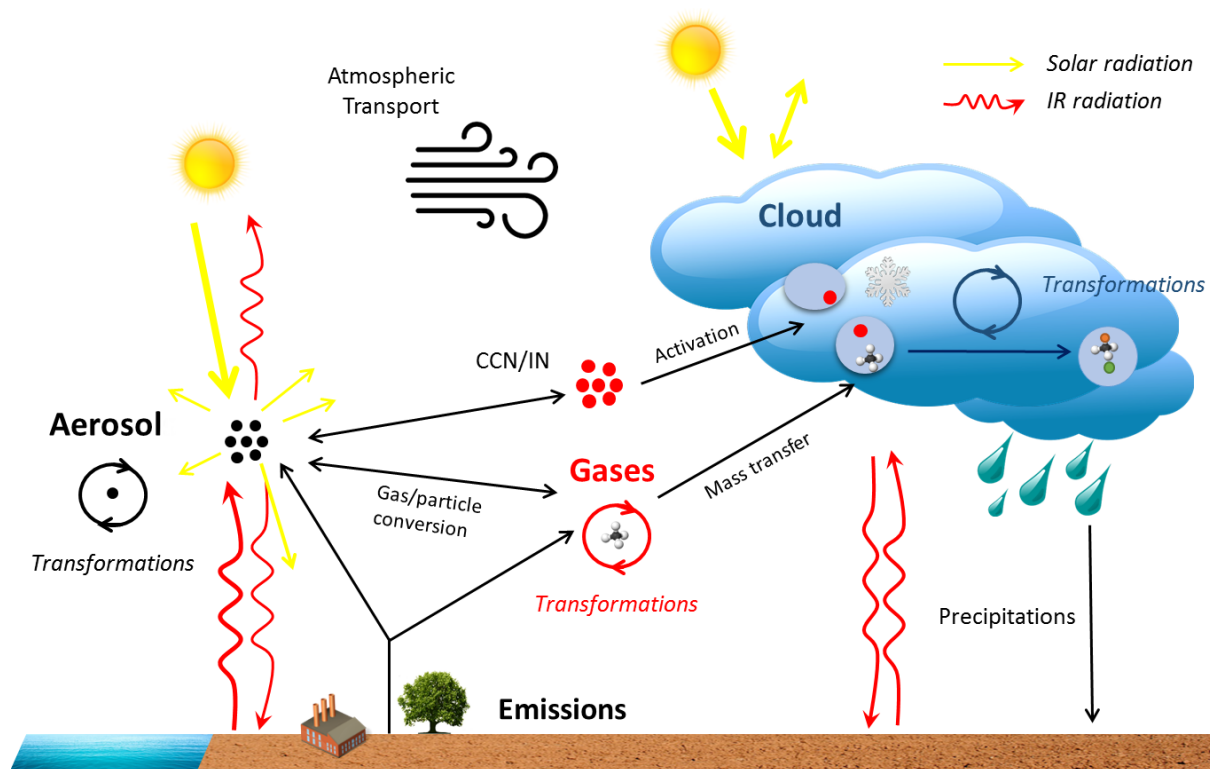
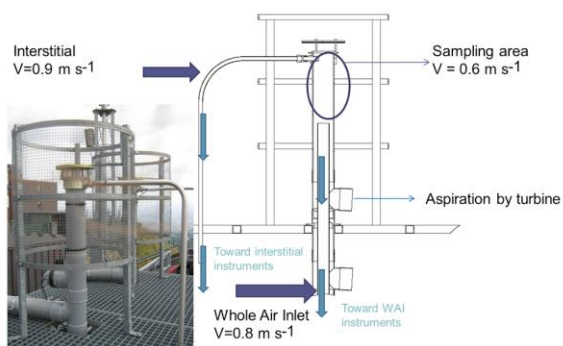


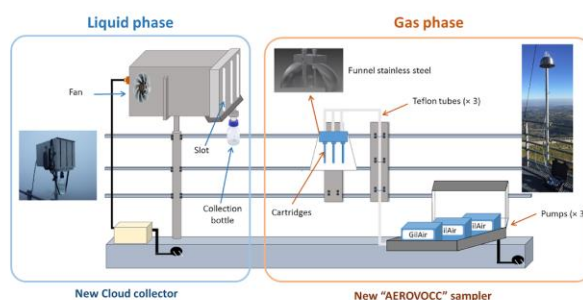
Figure 5: Schematic representation of atmospheric processes linking aerosol particles, clouds, precipitation, and radiation.



a) INLET




b) AEROVOCC



c) TRAIN INSTRUMENTATION



d) LIDAR



e) WIND TUNNEL

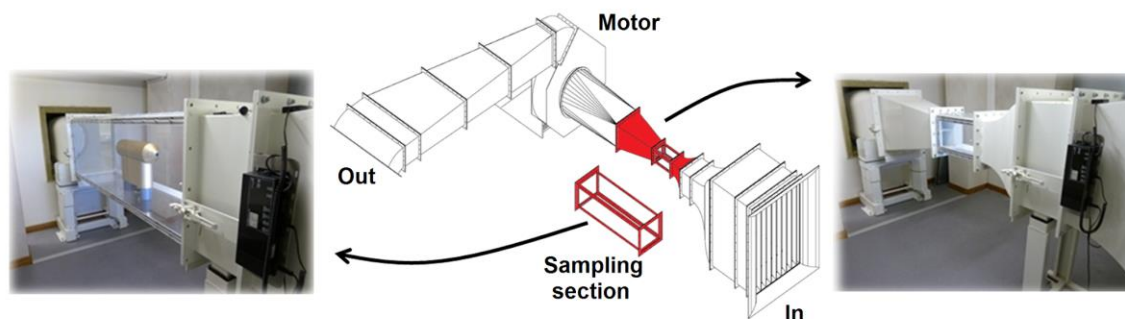


Figure 6: Examples of instrumental development. (a) Inlet for gas and aerosol sampling, (b) AEROVOCC : *in-situ* multiphasic VOC sampling system, (c) Tourist train instrumentation, (d) LIDAR COPLid development and (e) wind tunnel.

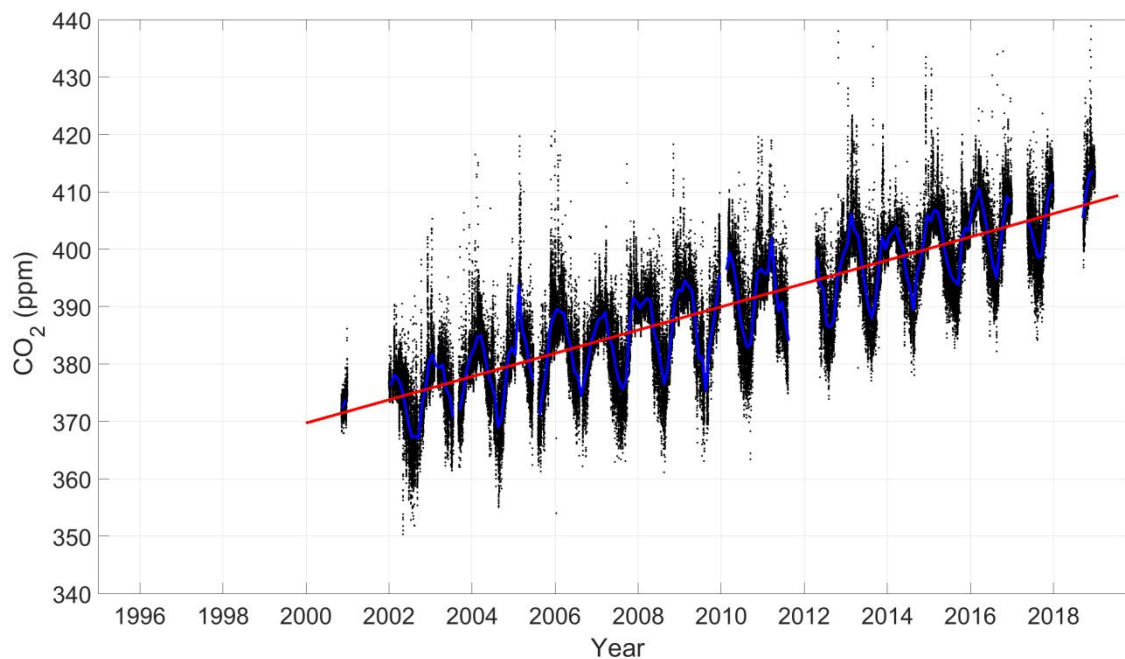


Figure 7: Long series of CO₂ at PUY station (slope: $+20.2 \pm 1.7$ ppm per decade). The color code is the same as Figure 4.

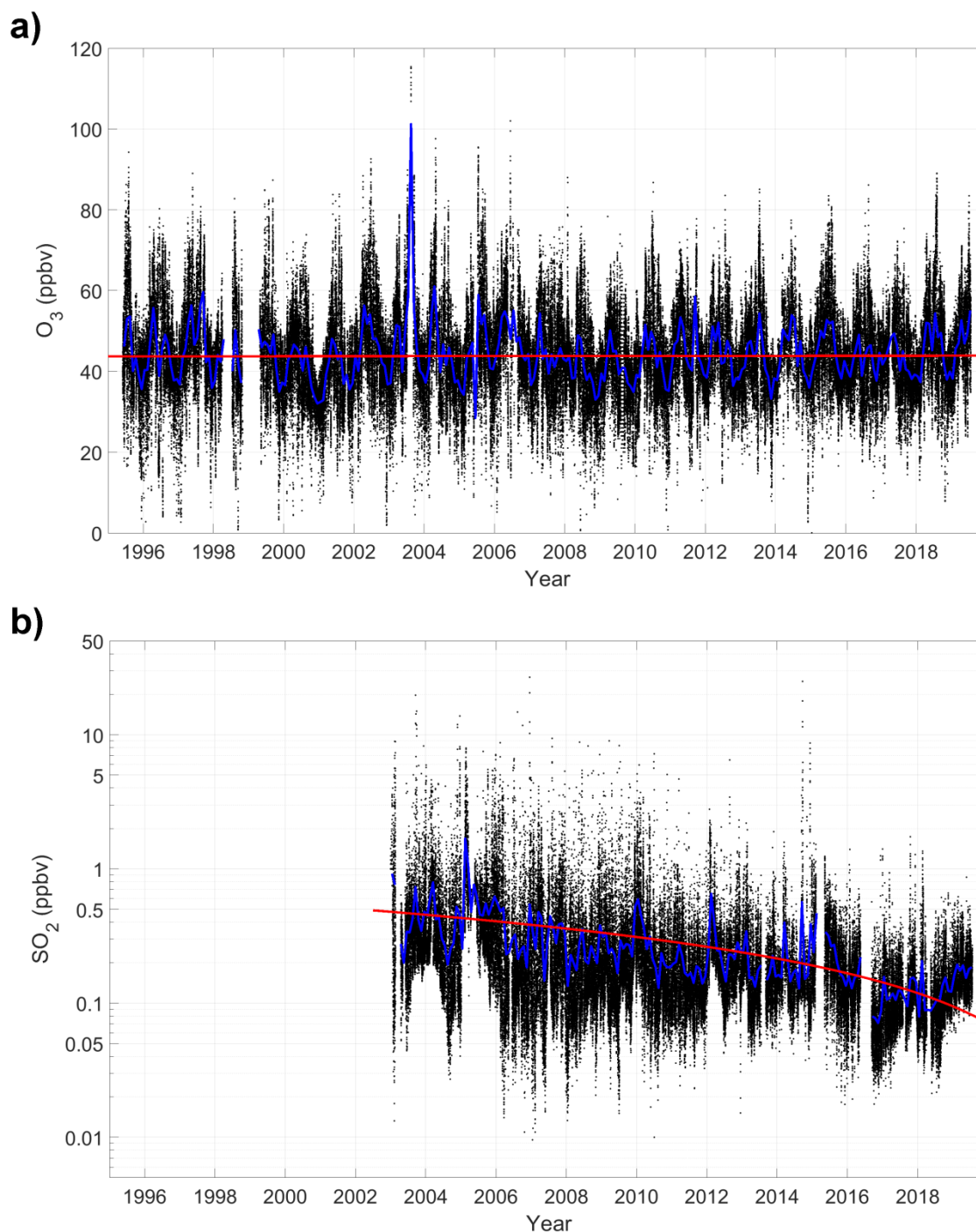


Figure 8: Long series of reactive gases at PUY station: O_3 (a, slope: -0.1 ± 1.2 ppbv per decade) and SO_2 (b, slope: -0.23 ± 0.05 ppbv per decade). The SO_2 values have been plotted on a logarithmic y axis. The color code is the same as Figures 4 and 7.



1240 **Appendix A: List of acronyms**

ACSM : Aerosol Chemical Speciation Monitor

ACTRIS : Aerosol Cloud and Trace gases Research Infrastructure

AERONET : Aerosol Robotic Network

AIS : Air Ion Spectrometer

1245 AQUA-AIRS : Atmospheric Infrared Sounder

BC : Black Carbon

BIOCAP : Impact biologiques et photochimiques sur la capacité oxydante du nuage

CCNc : Cloud Condensation Nuclei chamber

CHAIN : Characterisation of atmospheric ice nuclei

1250 CLAP : CLimate Relevant Aerosol Properties

CLEPS : Cloud Explicit Physico Chemical Scheme

CNRS : Centre National de la Recherche Scientifique

CO-PDD : Cézeaux-Aulnat-Opme-Puy De Dôme

COSMIC –FORMOSAT : Constellation Observing System for Meteorology, Ionospheric, and Climate

1255 CPC : Condensation Particle Counter

CRDS : Cavity Ring-Down Spectroscopy

DMA : Differential Mobility Analyzer

EARLINET : European Aerosol Research Lidar Network

ECMWF : European Centre for Medium-Range Weather Forecasts

1260 ENSTA : École nationale supérieure de techniques avancées (Brest)

EUSAR : European Supersites for Atmospheric Research

GAW : Global Atmosphere Watch

GC-FID : Gas Chromatography – Flame Ionization Detector

GCMS : Gas Chromatography Mass Spectrometry

1265 GHG : GreenHouse Gases

GLONASS : GLObal NAVigation Satellite System

GPS : Global Positioning System

HTDMA : Hygroscopic Tandem Differential Mobility Analyser

HYMEX : HYdrological cycle in Mediterranean EXperiment

1270 ICOS : Integrated Carbo Observation System



- INSU : Institut National des Sciences de l'Univers
 IRSN : Institut de Radioprotection et de Sûreté Nucléaire
 JMA : Japan Meteorological Agency
 KNMI : Royal Netherlands Meteorological Institute
- 1275 LA : Laboratoire d'Aérodynamique (Toulouse)
 LaMP : Laboratoire de Météorologie Physique (Clermont Ferrand)
 LIDAR : Light Detection and Ranging
 LSCE : Laboratoire des Sciences du Climat et de l'Environnement (Paris)
 MAAP : Multiangle Absorption Photometer
- 1280 MRR : Micro Rain RADAR
 NAIS : Neutral cluster and Air Ion Spectrometer
 NASA : National Aeronautics and Space Administration
 NOAA : National Oceanic and Atmospheric Administration
 NTP : Normal Temperature and Pressure
- 1285 OPC : Optical Particle Counter
 OPERA : Permanent observatory of the radioactivity
 OSU : Observatoire des Sciences de l'Univers
 OPGC : Observatoire de Physique du Globe de Clermont Ferrand
 PSM : Particle Size Magnifier
- 1290 PTR-TOF-MS : Proton Transfer. Reaction - Time of Flight - Mass Spectrometer
 PVM : Particule Volume Monitor
 RADAR : Radio Detection and Ranging
 RAMCES : Réseau Atmosphérique de Mesure des Composés à Effet de Serre
 RENAG : REseau NAational GNSS permanent
- 1295 SMPS : Scanning Mobility Particle Sizer
 TEOM-FDMS : Tapered Element Oscillating Microbalance-Filter Dynamic Measurement System
 UHF : Ultra High Frequency
 VHF : Very High Frequency
 WAI : Whole Air Inlet
- 1300 WIBS-NEO : Wideband Integrated Bioaerosol Sensor